

(c) crown copyright

(*10886-35) Wt. 94632-2512 ISON II/42 T.S. 700 (*12924-9305) Wt. 15187-523 ISON 6/43 T.S. 700

OPERATIONS RECORD BOOK

OPERATIONS RECORD BOOK

FORM 541.

DETAIL OF WORK CARRIED OUT

By No. 78 Squadron, Breighton,

19.44

SECRET

No, of pages used

PAGE No. 344

(*05II) Wt. 9255-36 60,000 5/42 T.S. 700 (*0506-95II) Wt. 9531-8345 105M 10/4 T.S. 700 FOR THE MONTH OF APRIL

	AIRCRAFT		Duty	Tı	ME	DETAILS OF SORTIE OR FLIGHT	REFERENCE
DATE	Type & Number	CREW	DUTY	UP	Down		
9/4/44	Halifax, 111.	Aus.F/Sgt.Buchananmil. F/O.Rayment D.	(Capt) Bombing	22 08	0216	happy served conce.	
		F/S.McKenzie. A.	(Bomb) LILLE (W/Op)			The primary target was attacked and bombed at 00 40 hours, from a height of 15,000 feet. Bombed centre of four to five	
	TATAL DE	Sgt. Bailey, W.	(F/Eng)			Red T.I.s. Very large explosion seen in target area at occ 50 hours, as A/C was crossing coast on wat out.	
DVFVY.	347.17.55,447		(R.G.) M.U.)			Ju nours, as 40 mm description	
		gt. Englishers,	(a.0.)				
9/4/44	Halifax, 111	F/L. Gordon-Davis, R.	(Capt) Bombing	21 54	02x10		
		Sgt. Laws. C.	(Bomb) LILLE			The primary targetowas attacked and bombed at 66 43 hours, from a height of 15 400 feet. Cluster of three Red T.I.s.	
	D.V.901, 111	F/S.Gillam, K. Sgb.Stark, J.	(W/Op) (F/Eng)	The state of	Ne Stor	geen humming on ground . T.T.S. appeared concentrated and	
D ., 11, 11		Sgt.Charles, E.	(R.G.) (M.U.)			many bomb bursts seen, Large bright orange explosion seen at 00.53 hours.	
9/4/44	Helifey 114	Can,F/S,Christianson,	(Capt) Bombing	22 09	02 41	endered more alless on a prage of success longuage	
7/4/44	M.Z. 577.	Sgt. King. C.	(Nav)			The primary target was attacked and bombed at 66 44 hours,	1 1 2 2 3 N
	Can.		(Bomb) LILLE (W/Op)			from a height of 15.500 feet. Centre of two Red T.I.s	
	* TENT	Sgt.Davidson, G.	(F/Eng)			am hamb / sight Attack enneared well concentrated round	
	Can.	Sot.Fleet: J	(R.G.)	Describer	VIS. 73	T.I.S. Huge explosion seen in target area at 00 46 hours, One 1x \$600 hung up and was jettisened.	
3/5,45		Sgt.Darani, H.	(x.u.)			VIC 12 ACCO HANG OF THE STREET	
9/4/44	Halifax, 111.	P/O.Broadhurst, J.	(Capt) Bombing	21 55	02 00		
	L.V. 869	F/O. Sanders, R. Sgt. Jamieson, A.	(Nav) (Bomb) LILLE		- C - C	The primary target was attacked and bombed at 00 40 hours,	
		Set Phillips. M.	(W/Op)			from a height of 15. 400 feet. Centre of three Red T.I.S.	
		Set Larkworthy, G	(F/Eng)			in bomb/sight. Very large explosion seen in target area at 00 52 hours, also many bomb bursts.	
			(R.G.)			at vo ye nous, also many bear but some	
and the same	n.A. Abo.	Services in	(SA (ATAC)				
9/4/44	Halifax, 111.	F/S.Carter, A.	(Capt) Bombing	22 01	02 21		
	L.V.915.	Sgt. King, D. Sgt. Pinkerton, F.	(Nev)			The primary target was attacke and bombed at 00 46 hours,	
		Sgt.Price. G.	(W/Op)			from a height of 15,000 feet. One Red T.I. in bomb/sight.	
		Set.Crompton, J.	(F/Eng)			Many bomb burst observed, Terrific explosion seen at	
	The second second		(R.G.)			00 41 10413	
	F. V. 939.	Skeekshes, D		- too ind			•
				ria.	1,000.04	THE PARTY OF PROPERTY AND ADDRESS.	100 100
Spire.	TARRESTORS	7904	25514				-
	C SECTION						
				MISSE SEN			STATE OF THE PARTY NAMED IN

	PUBLIC RECORD OFFICE	1	2	3	11	5	6
Reference:-	Stem (East)					1	18
AIR 27/66	24		_			_	
AIR 2//00)		4	1		2	
		111	111			111	11
COPYRIGHT - NOT TO BE	REPRODUCED PHOTOGRAPHICALLY	WITHOUT	PERMI	SSION		100	

PUBLIC RECORD OFFICE 1 2 3 4 5 6

AIR 27/661

COPYRIGHT - NOT TO BE REPRODUCED PHOTOGRAPHICALLY WITHOUT PERMISSION

MINE COLOR	American			DUTY	Tr	ME	DETAILS OF SORTIE OR FLIGHT	REFERENCE
DATE	AIRCRAFT Type & Number	CREW	1	JUIY	UP	Down		
9/4/44		Can.F/L.Harris,	F. (Capt)	Bombing	21 51	02 09		
, 4	L.V. 939.	F/S. Woodward,	J. (Nav)					
	Can	F/S.Preece,	L (Bomb)	LILLE.			The primary target was attacked and hombed at 00 41 hours, from a height of 16,000 feet. Centre of three Red T.I.s.	
	•••••	W/O. Harvey,	W, (W/Op)				from a height of 16,000 lest. Centre of three Red T.I.S.	
or sort trailers about		Sgt.Evans,	J. (F/Eng)			in bomb/sight. T.I.s appeared well concentrated . Terrific	
- Hab		Sgt.Hamlyn,	E, (R.G.)				explosion seen at 00 53 hours.	
		Sgt. Carey-Wood,	D, (M.U.)		······			
		95.						
0/0/44	Halifax,111.	F/L.Bennett,	S. (Capt)	Bombing,	21 5	3 02 14		
	L.V. 796.	F/S.Kerr,	J. (2nd P	ilot)				
		P/O Gorley.	W (Nav)				To the state of and hombod of CO 70 house	
		F/0. Officer,	H. (Bomb)	LILLE.	PIC MIT		The primary target was attacked and bombed at 00 39 hours,	
		Sgt.Wright,	C. (W/Op)				from a height of 15 500 feet. Single red T.I. in bomb/sight	
100000000000000000000000000000000000000		Sgt. Hawthorne,	R. (F/Eng)			Bombing was concentrated around T.I.s. Very large red	
		P/O. Herbert,	A. (R.G.)		•••••		explosion seen in target area at 00 44 hours.	
	Cart.	F/S. Bongard,	J. (M.U.)					
No.	130775 00 - 424							
			** (0:-1)	Bombing,	22 26	.02.33	manufaction appropriate and man perstance .	
9/4/44	Halifax 111.	Can.F.S.McLear,	C. (Nav)	DOMINITINES				A Charles
	L.V.957	Can.F/S.McLear, LT. Evans, Sgt:Kelley,	S (Bomb)	TILLE			The primary target was attacked and bombed at 00 42 hours	·
	Con	F/S.Connor.	R. (W/Op)				from a height of 15,000 feet. Bombed centre of three clus	ters
	Cari	Sgt.White,	W. (F/Eng	\			each consisting of about three Red T.T.s. P.F F.F. well	
***************************************		W/O.Woods,	E. (R.G.)	•			concentrated and many bomb burst seen around T.I.s. Large	
		Sgt. Angus,	J. (M.U.)				circle of yellow flame seen burning in eastern portion	
		oge, kingda,	0.(22,00)				of target area.	
		elle entrary					*	
		1						
9/4/44	Halifax. 111.	F/O Speller.	J. (Capt)	Hombing	22 13	02.37	***************************************	
	L.V.901.	F/O.Speller. F/O.Kadwill,	H. (Nav)		S. C.		The primary target was attacked and bombed at 00 41 hours,	
		F/L.Dalrymple.	A. (Bomb.)	LILIE			from a height of 15, 000 feet. Centre of four Red T.I.s.	
	**************************************	Sgt. Nicholls,	R. (W/Op)		A 10-20 A 10 A		in bomb/sight Lerge Explosion seen at 00 43 hours.	
		Sgt.Hayward,	A. F/Eng)				
EVE-YES	20 20 W 1 2 3	Sgt.Line,	A. (R.G.)				-	
		Sgt.Englfield,	D. (M.U.)	0M-940				
30		, , , ,					The state of the s	
9/4/44	Halifax, 111.	F/O.McCaptney,	J. (Capt)	Bombing	22 00	01 09	· x · · · · · · · · · · · · · · · · · ·	
7, 4	L.V.958.	F/O.Holgate,	N. (Bomb)	-	1	1	service used a control town data? Compay courts of toll, in it	48
		Set. Brown.	N. (Nav)	LILLE.			Returned early owing to Starboard Inner Engine U/S.	·
	·	Set. Waltham.	J. (W/Op)			Park Tipe Vincible 1	Furthest phint reached was 52 25N/00 50W. All Bombs	il.
	· · · · · · · ·	Sgt.Gibbs,	H. (F/Eng)			jettisoned safe.	1
STANGER	1	Sgt.Drewett,	A. (R.G.)	No. 15 19	100 W	Hart C	TOMESTATE BOOKS REPORTED TO	
Salar Sa	Can	Sgt.Bourque,	A. M.U.					
	-	Surra day,			776	10000	The state of the s	TOWNSHIP

K.A.F. FORM 541. OPERATIONS RECORD BOOK DETAIL OF WORK CARRIED OUT **SECRET** PAGE No. 345 By No 78 Squadron Breighton. FOR THE MONTH OF APRIL ...19.44. (*12761-9511) Wt. 22229-1124 70M 8/43 T.S. 700 TIME AIRCRAFT Type & Number REFERENCES. CREW DATE DUTY DETAILS OF SORTIE OR FLIGHT Up Down

FORM 541.

DETAIL OF WORK CARRIED OUT

By ... No 78 Squadron Breighten.

pr in Michiganican's professor's

SECRET

DATE Type & Nomes 9/4/44 Halifax, 111, P/C. Murray, W. (Sapt) Bombing 22 C4 O2 C0 The primary target was attacked and bombed at CO 40 hours, from a height of 15, 500 feet; Cluster of four Ref 2.1.5. in heavylaight, P.Y.P. will concentrated. Large orange Red explosion seen in target area at 0.4 hours, from a height of 15, 500 feet; Cluster of four Ref 2.1.5. in heavylaight, P.Y.P. will concentrated. Large orange Red explosion seen in target area at 0.50 hours, from a height of 15, 500 feet; Mean centre of four Ref 2.1.5. in heavylaight, P.Y.P. will concentrated. Large orange Red explosion seen in target area at 0.50 hours, from a height of 15, 000 feet; Mean centre of four Ref 2.1.5. from a height of 15, 000 feet; Mean centre of four Ref 2.1.5. from a height of 15, 000 feet; Mean centre of four Ref 2.1.5. from a height of 15, 000 feet; Mean centre of four Ref 2.1.5. from a height of 15, 000 feet; Mean centre of four Ref 2.1.5. from a height of 15, 000 feet; Mean centre of four Ref 2.1.5. from a height of 15, 000 feet; Mean centre of four Ref 2.1.5. from a height of 15, 000 feet; Mean centre of four Ref 2.1.5. from a height of 15, 000 feet; Mean centre of four Ref 2.1.5. from a height of 15, 000 feet; Mean centre of four Ref 2.1.5. from a height of 15, 000 feet; Mean centre of four Ref 2.1.5. from a height of 15, 000 feet; Mean centre of four Ref 2.1.5. from a height of 15, 000 feet; Mean centre of four Ref 2.1.5. from a height of 15, 000 feet; Mean centre of four Ref 2.1.5. from a height of 15, 000 feet; Mean centre of four Ref 2.1.5. from a height of 15, 000 feet; Mean attacked and bombed at 00 Mean four Ref 2.1.5. from a height of 15, 000 feet; Mean four Ref 2.1.5. from a height of 15, 000 feet; Mean four Ref 2.1.5. from a height of 15, 500 feet; Mean feet and a feet and extra hig red explosion seen at 00 55 hours. 9/4/44 Halifax, 111. //s.frait, L. (Get) Bombing 2.1 feet and feet and extra hig red explosion seen at 00 55 hours. 9/4/44 Halifax, 111. //s.frait, L. (Get) Bombing 2.2 feet and extra hig red ex	REFERENCES
Section Sect	
Section Sect	
## Property of the primary target was attacked and bombed at 00 AQ hours. ## Property of the primary target was attacked and bombed at 00 AQ hours. ## Property of the primary target was attacked and bombed at 00 AQ hours. ## Property of the primary target was attacked and bombed at 00 AQ hours. ## Property of the primary target was attacked and bombed at 00 AQ hours. ## Property of the primary target was attacked and bombed at 00 AQ hours. ## Property of the primary target was attacked and bombed at 00 AQ hours. ## Property of the primary target was attacked and bombed at 00 AQ hours. ## Property of the primary target was attacked and bombed at 00 AQ hours. ## Property of the primary target was attacked and bombed at 00 AQ hours. ## Property of the primary target was attacked and bombed at 00 AQ hours. ## Property of the primary target was attacked and bombed at 00 AQ hours. ## Property of the primary target was attacked and bombed at 00 AQ hours. ## Property of the primary target was attacked and bombed at 00 AQ hours. ## Property of the primary target was attacked and bombed at 00 AQ hours. ## Property of the primary target was attacked and bombed at 00 AQ hours. ## Property of the primary target was attacked and bombed at 00 AQ hours. ## Property of the primary target was attacked and bombed at 00 AQ hours. ## Property of the primary target was attacked and bombed at 00 AQ hours. ## Property of the primary target was attacked and bombed at 00 AQ hours. ## Property of the primary target was attacked and bombed at 00 AQ hours. ## Property of the primary target was attacked and bombed at 00 AQ hours. ## Property of the primary target was attacked and bombed at 00 AQ hours. ## Property of the primary target was attacked and bombed at 00 AQ hours. ## Property of the primary target was attacked and bombed at 00 AQ hours. ## Property of the primary target was attacked and bombed at 00 AQ hours. ## Property of the primary target was attacked and bombed at 00 AQ hours. ## Property of the pr	
Sgt. Mailroy, N. (17/20) Sgt. Mailroy, N. (17/20) Sgt. Mailroy, N. (17/20) Sgt. Mailroy, O. (R. G.) Sgt. Mailroy, D. (M.	
Set Malors, G. (R.G.) Sech Mison, G. (R.G.) Sech Mison Mison, G. (R.G.) Sech Mison, G. (R.G.) Sech Mison, G. (R.G.) L.V.875. F.O.Bell, A. (Nev) Set Regrammy, B. (Bord) Set Regrammy, B. (Bord) Set Regrammy, B. (Bord) Set Regrammy, B. (R.G.) Set Regrammy, G. (R.G.) Sec Regr	
Set. Wilson, C. (N. C.) Sec. Wilson, F.	
9/4/44 Halifax, 111. F/L. Doma, B. (Capt) Bombing 22 44. 02 07 The primary target was attacked and bombed at .00 43 hours graph that the primary target was attacked and bombed at .00 43 hours graph that the primary target was attacked and bombed at .00 43 hours graph that the primary target was attacked and bombed at .00 43 hours are at 00 41 hours and at 00 52 hours, One in 1, 100 hours, Byland and 1, 100 hours and at 00 52 hours, One in 1, 100 hours, Byland and 1, 100 hours and at 00 52 hours, One in 1, 100 hours, Byland and 1, 100 hours and at 00 52 hours, One in 1, 100 hours, Byland and 1, 100 hours and at 00 1, 100 hours, Byland and 1, 100 hours, Byland B	
L.V.875. F/O.Boll, A.(Nev) Bellomb Lillis The primary target was attacked and hombed at 00 43 hours are at 00 40 hours, and 10 50 hours orange in colour. Aus.F/S.Sapanon, F.(W/Op) Bet.Bell. J.F/Em)	
L.V.875. FO.Boll, A. (Nev) B. Bomb) LILLE The primary target was attacked and hombad at .00 .43 hours Aus.F/S.Sampson, F. (W/Op) St. Bell. J. (F/Sn) St. Bell. J. (F/Sn) St. Bell. J. (F/Sn) Gram a height of 15,000 feeth liean centre of four Red T. I. bom an groung-an-bomb/sight. Two large emplosions seen in targe area at 00 .44 hours and at 00 .52 hours, One ix 1,000 lb area at 00 .44 hours and at 00 .52 hours, One ix 1,000 lb and 1,500 lb hung up over target area and were jettisoned. St. Follows, W. (Nat) F. (Nat) Seen at 00 .50 hours orange in colour. Aus.F/S.Joiner, F. (N. U.) St. Red. (R. 6.) St. Red. (R. 6	
Aus. 7/S. Sampson, F. (W/O) Bot. Fell. J. (F/Eng) Can Sgt. Dyment, L. (R.G.) Ggt. Dyment, L. (R.G.) Ggt. Dyment, L. (R.G.) Ggt. Dyment, J. (H.G.) F. (M.G.) Ggt. Dyment, J. (H.G.) F. (M.G.) F. (M.G.) Ggt. Dyment, W. (Nav) F. (M.G.) F. (M.G.) Ggt. Dyment, J. (H.G.) Ggt. Byment, J.	
Aus. F. W. O. Bet. Fell. J. F. Emg. are at 00 1 hours and at 00 52 hours, One 1x 1,000 lb are at 00 1 hours and at 00 52 hours, One 1x 1,000 lb are at 00 1 hours and at 00 52 hours, One 1x 1,000 lb and 1x500 lb hung up over target area and were jettleored. Set. Fell. J. O. D. Set. Forman Beight of 15,000 feet one Red T.I. in bomb/sight. Forman height of 15,000 feet one Red T.I. in bomb/sight. Forman height of 15,000 feet one Red T.I. in bomb/sight. Forman height of 15,000 feet one Red T.I. in bomb/sight. Forman height of 15,000 feet one Red T.I. in bomb/sight. Forman height of 15,000 feet one Red T.I. in bomb/sight. Forman height of 15,000 feet one Red T.I. in bomb/sight. Forman height of 15,000 feet one Red T.I. in bomb/sight. Forman height of 15,000 feet one Red T.I. in bomb/sight. Forman height of 15,000 feet one Red T.I. in bomb/sight. Forman height of 15,000 feet one Red T.I. in bomb/sight. Forman height of 15,000 feet one Red T.I. in bomb/sight. Forman height of 15,000 feet one Red T.I. in bomb/sight. Forman height of 15,000 feet one Red T.I. in bomb/sight. Forman height of 15,000 feet Single Red T.I. in bomb/sight. Forman height of 15,000 feet Single Red T.I. in bomb/sight. Forman height of 15,000 feet Single Red T.I. in bomb/sight. Forman height of 15,000 feet Single Red T.I. in bomb/sight. Forman height of 15,000 feet Single Red T.I. in bomb/sight. Forman height of 15,000 feet Single Red T.I. in bomb/sight. Forman height of 15,000 feet Single Red T.I. in bomb/sight. Forman height of 15,000 feet Single Red T.I. In the primary target was attacked and bombed at 00 44 hours, Set Wedler Single Red T.I. In the primary target was attacked and bombed at 00 44 hours, Set Wedler Single Red T.I. In the primary target was attacked and bombed at 0	ag
Aus. F.S. Sembol. Sgt. Perl.	96
Sqt.Pyment, Le(R.G.) Sqt.Pyment, Le(R.G.) Sqt.Pyment, J. (M.U.) Sqt.Pyment, J. (M.D.) Sqt.Pyment. (M.D.)	
Set. Sement. J. (M. U.)	
9/4/44 Halifax, 111. F/L. Downs, B. (Capt) Bombing 21.57 02.04 L.V. 872. NE.F/S. Hendry, W. (Nav) F/S. Sharwin, A. (Bomb) LILLE F/S. Garget, F. (W/D) Study Downs, B. (Capt) Bombing 21.57 02.04 Aus.F/S. Tother, F. (W,D) 9/4/44 Halifax, 111. F/S. Tait, L. (Capt) Bombing 21.56 02.03 L.V. 87/. F/S. Tait, L. (Bomb) LILLE From a height of 15,000 feet, One Red T.L. in bomb/sight, Ray, bomb, seen bursting, under T.L.s. Terrific. explosion seen at 00.50 hours orange in colour. 9/4/44 Halifax, 111. F/S. Tait, L. (Capt) Bombing 21.56 02.03 L.V. 87/. F/S. Tait, L. (Bomb) LILLE from a height of 15,500 feet, Single Red T.L. in bomb/sight from a height of 15,500 feet, Single Red T.L. in bomb/sight strikenam, F. (W,D) Aus. Str. Smith, 321) W. (F/Sng) Aus. Str. Smith, 321) W. (F/Sng) Aus. Str. Rudd, R. (R.t.) 9/4/44 Halifax, 111. F/S. caill, R. (Capt) Bombing 22.05 02.18 L.V. 876 Sg. Flint, G. (Nev) L.V. 876 Sg. Flint, G. (Nev) Can. Str. Smith, Smith, Smith, Str. Smith, Smith, Str. Smith, Str. Smith, Str. Smith, Str. Smith, Str. Smith, Str. Smith, Smith	
Second S	
L.V.872. MB.F/S. Hendry, W. (Nav) F/S. Sharwin, A. (Bomb) F/S. Sharwin, A. (Bomb) F/S. Sharwin, A. (Bomb) F/S. Sharwin, A. (Bomb) F/S. Garget, F. (W/D) Sgt. Jupp, G. (F/Eng) Aus.W/O.pawson, R. (R.c.) Aus.F/S. Joiner, F. (M.U.) 9/4/44 Halifax, 111. F/S. fait, L. (Capt) Bombing 21 56 02 05 L.V.87/F/S. Hendry, L. (Bomb) LILLE Sgt. Keenan, W. (W/D) Sgt. Smith, 321) Sgt. Smith, 321, W. (F/Eng) Aus. Sgt. Rudd, R. (R.g.) Sgt. Smith, 321, W. (F/Eng) Sgt. Smith, 321, W. (F/Eng) Sgt. Smith, 321, R. (Gapt) Bombing 22 05 02 18 L.V.87/S. Sgt. Flint, G. (Ray) Can F/S. Sgt. Flint, G. (Ray) The primary target was attacked and bombed at 00 44 hours, and extra big red explosion seen at 00 55 hours. From a height of 15,000 feet, Single Red T.I. in bomb/sight attack appeared concentrated. Many-bomb-bursts observed and extra big red explosion seen at 00 55 hours. From a height of 15,000 feet, Single Red T.I. in bomb/sight attack appeared concentrated. Many-bomb bursts observed and extra big red explosion seen at 00 55 hours. From a height of 15,000 feet, Single Red T.I. in bomb/sight attacked and bombed at 00 44 hours, for a sighting T.E.A/C, own Bombs seen to burst just to Bast of Sgt. Modern, D. (F/Eng)	
F/S. Garget, F. (W/D) From a height of 15,000 feet, One Red T.L. in bomby signt, F/S. Garget, F. (W/D) Sept. Many Dombs seen bursting under T.L.S. Terrific explosion Seen at 00 50 hours orange in colour. Aus. F/S. Tother, F. (M. U.) 9/4/44 Halifax.111. F/S. Tait, L. (Capt) Bombing 21 56 02 03 L.V. 87/6 F/S. hamkins, B. (Nay) Can. F/S. Wetherby, L. (Bomb) LILLE Sgt. Smith, 321) W. F/King, Aus. Sgt. Smith, 321) W. F/King, Aus. Sgt. Rudd, R. R. C. Sgt. Grahami R. (M. U.) 9/4/44 Halifax.111. F/S. Gill, R. (Capt) Bombing 22 05 02 18 L.V. 87/6 Sgt. Flint, G. (Nay) Sgt. Smith, Sci. Smith Sci. R. (M. U.) 9/4/44 Halifax.111. F/S. Gill, R. (Capt) Bombing 22 05 02 18 L.V. 87/6 Sgt. Flint, G. (Nay) Gan. Sgt. Sanders, J. (Bomb) LILLE From a height of 15, 200 feet, Target identified by Red T.L. Sgt. Sci. Sanders, J. (Bomb) LILLE From a height of 15, 200 feet, Target identified by Red T.L. Sgt. Noderew, D. (F/King) Bombed elightly Bast of markers due to evasive action on sightwoodrew, D. (F/King) Bombed elightly Bast of markers due to evasive action on sighting T.S. A/C. Own Bombs seen to burst just to Hast of Sgt. Miller, F. (R. C.) Sgt. Mill	
## Aus. ## Aus	
Seen at 00 50 hours orange in colour. Aus. 7/S. Dawson, R. (R.C.) Aus. 7/S. Joiner, F. (M.U.) 9/4/44 Halifax. 111. F/S. Tait, L. (Capt) Bombing 21 56 02 03 L. V. 87/. F/S. Hawkins, B. (Nav) Can. F/S. Wetherby, L. (Bomb) LILIE From a height of 15,500 feet, Single Red T. I. in bomb/sight Sgt. Semith, 321) W. (F/Eng) Aus. Sgt. Rudd, R. R. C. Sgt. Rudd, R. R. R. Sgt. Rudd, R. Sgt.	
Aus. 7/0. Dawson, R. (R. C.) Aus. 7/S. Todner, F. (M. U.) 9/h/44 Halifax 111. F/S. Tait, L. (Capt) Bombing 21 56 02 03 L.V. 87/s. F/S. Hawkins, B. Nay Can. F/S. Wetherby, L. (Bomb) LILLE The primary target was attacked and bombed at 00 39 hours Can. F/S. Wetherby, L. (Bomb) LILLE from a height of 15,500 feet, Single Red T.I. in bomb/sight Sgt. Keenan, W. (W/DD) Sgt. Smith, 321) W. F/Kng) Aus. Sgt.Rudd, R. (R. C.) Sgt. Grahami R. (M. U.) 9/4/44 Halifax, 111. F/S. Gill, R. (Capt) Bombing 22 05 02 18 Sgt. Sci. Flint, G. (Nay) Can. Sgt. Sanders, J. (Bomb) LILLE from a height of 15, 200 feet, Target identified by Red T.I. Sgt. Salin, T. (W/DD) Sgt. Woodrew, D. (F/Sng) Sgt. Woodrew, D. (F/Sng) Sgt. Willer, F. (R. C.) Sighting T.E. A/C. (Own Bombs seen to burst just to East of Sgt. Willer, F. (R. C.) Sighting T.E. A/C. (Own Bombs seen to target area at 00 44)	
9/4/44 Halifax 111. F/S. Tait, L. (Capt) Bombing 21 56 02 03 L.V.87/. F/S. Hawkins, B. (Nav) The primary target was attacked and bombed at 00 39 hours. Can. F/S. Wetherby, L. (Bomb) LILLE Sgt. Keenan, W. (W/Op) Sgt. Keenan, W. (W/Op) Sgt. Keenan, W. (W/Op) Aus. Sgt. Rudd, R. (R.C.) Aus. Sgt. Rudd, R. (R.C.) Sgt. Grehami R. (M. U.) 9/4/44 Halifax 111. F/S. cill, R. (Capt) Bombing 22 05 02 18 L.V.876 Sgt. Flint, G. (Nav) Can. Sgt. Senders, J. (Bomb) LILLE from a height of 15, 200 feet, Target identified by Red T.I. Sgt. Eakin, T. (W/Op) Sgt. Woodrew, D. (F/Eng) Bombed elightly East of markers due to evasive action on sighting T.E. A/C. Own Bombs seen to burst just to East of Sgt. Willer, F. (R.C.)	
L.V.87/* F/S. Hawkins, B. (Nav) Can. F/S. Wetherby, L. (Bomb) LILLE The primary target was attacked and bombed at 00 39 hours from a height of 15,500 feet. Single Red T.I. in bomb/sight Sgt. Smith, 321) W. (F/Eng.) Aus. Sgt. Rudd, R. (R.G.) Sgt. Grahami R. (M.U.) 9/4/44 Halifax, 111. F/S. Gill, R. (Capt) Bombing 22 05 02 18 L.V.876 Sgt. Flint, G. (Nav) Can. Sgt. Sanders, J. (Romb) LILLE Sgt. Eakin, T. (W.Op) Sgt. Woodrew, D. (F.Fing.) Bombed elightly East of markers due to evasive action on sighting T.E. (C. Own Bombs seen to burst just to East of Sgt. Miller, F. (R.G.) Sighting T.E. (C. Own Bombs seen to burst just to East of Sgt. Miller, F. (R.G.)	
L.V.877. F/S. Hawkins, B. (Nav) Can. F/S. Wetherby, L. (Bomb) LILLE St. Keenan, W. (W/Op) St. Smith, 321) W. (F/Eng) Aus. Sgt. Rudd, R. (R.G.) Sgt. Grahami R. (M.U.) 9/4/44 Halifax, 111. F/S. Gill, R. (Capt) Bombing 22 05 02 18 L.V.876 Sgt. Flint, G. (Nav) Can. Sgt. Sanders, J. (Bomb) LILLE Sgt. Eakin, T. (W/Op) Sgt. Woodrew, D. (F/Eng) Bombed elightly East of markers due to evasive action on sighting T.E. (C. Own Bombs seen to burst just to East of Sgt. Wollier, F. (R.G.) Sighting T.E. (C. Own Bombs seen to burst just to East of Sgt. Woodrew, D. (F/Eng) Sighting T.E. (C. Own Bombs seen to burst just to East of Sgt. Wollier, F. (R.G.)	
Can. /S. Wetherby. L. (Bomb) LILLE Sgt. Keenan, W. (W/Op) Sgt. Smith, 321) W. F. Eng. Attack appeared concentrated. Many bomb bursts observed and extra big red explosion seen at 00 55 hours. Aus. Sgt. Rudd. R. (R.G.) Sgt. Crahami R. (M.U.) 9/4/44 Halifar, 111. F/S. Gill. R. (Capt) Bombing 22 05 02 18 L. V. 876 Sgt. Flint. G. (Net) Can. Sgt. Sanders. J. (Bomb) LILLE Sgt. Eakin. T. (W/Op) Sgt. Woodrew, D. (F/Eng) Bombed slightly Bast of markers due to evasive action on sighting T.E. A/C. Own Bombs seen to burst just to East of Sgt. Miller. F. (R.G.)	
Sgt.Smith, 321) W. [F/Eng). Aus.Sgt.Rudd, R. (R.C.) Sgt.Grehaml R. (M.U.) 9/4/44 Halifax.111. F/S.Gill, R. (Capt) Bombing 22 05 02 18 L.V.876 Sgt.Flint, G. (Nav) Can.Sgt.Sanders, J. (Bomb) LILLE Sgt.Earlin, T. (W/Op) Sgt.Woodrew, D. (F/Eng) Sgt.Woodrew, D. (F/Eng) Sgt.Woodrew, F. (R.C.) Sgt.Miller, F. (R.C.)	t
Sgt.Smith, 321) W. [F/Eng). Aus.Sgt.Rudd, R. (R.C.) Sgt.Grehaml R. (M.U.) 9/4/44 Halifax.111. F/S.Gill, R. (Capt) Bombing 22 05 02 18 L.V.876 Sgt.Flint, G. (Nav) Can.Sgt.Sanders, J. (Bomb) LILLE Sgt.Earlin, T. (W/Op) Sgt.Woodrew, D. (F/Eng) Sgt.Woodrew, D. (F/Eng) Sgt.Woodrew, F. (R.C.) Sgt.Miller, F. (R.C.)	
Aus. Sgt. Rudd, R. (R. C.) Sgt. Grahami R. (M. U.) 9/4/44 Halifax.111. F/S.Gill, R. (Capt) Bombing 22 05 02 18 L.V. 876 Sgt. Flint, G. (Nav) Can. Sgt. Sanders, J. (Romb) LILLE from a height of 15,200 feet. Target identified by Red T.I. Sgt. Eakin, T. (W/Op) Sgt. Woodrew, D. (F/Ing) Sgt. Woodrew, D. (F/Ing) Sgt. Woodrew, D. (F/Ing) Sgt. Miller, F. (R.C.)	The second second
9/4/44 Halifar,111. F/S.Gill, R. (Capt) Bombing 22 05 02 18 1. V. 876 Sgt.Flint, G. (Nav) Can. Sgt.Sanders, J. (Bomb) LILLE Sgt.Eakin, T. (W/Op) Sgt.Woodrow, D. (F/Eng) Sgt.Woodrow, D. (F/Eng) Sgt.Willer, F. (R.C.) Sgt.Willer, F. (R.C.)	
9/4/44 Halifax, 111. F/S. Gall, R. (Nav) L.V. 876 Sgt. Flint, G. (Nav) Can. Sgt. Sanders, J. (Bomb) LILLE Sgt. Eakin, T. (W/Op) Sgt. Woodrow, D. (F/Eng) Sgt. Woodrow, D. (F/Eng) Sgt. Miller, F. (R.C.) Sgt. Miller, Sgt. (R.C.)	
9/4/44 Halirax.111. F/S.GIII. R. (Apr.) L.V.876 Sgt.Filint, G. (Nav) Can.Sgt.Sanders, J. (Romb) LILIE Sgt.Eakin, T. (W/Op) Sgt.Woodrow, D. (F/Eng) Sgt.Woodrow, D. (F/Eng) Sgt.Willer, F. (R.C.) Sgt.Willer, F. (R.C.)	
Can Sgt. Sanders, J. (Bomb) LILLE The primary target was attacted the primary target was attacted to the primary target w	
Sgt. Eakin, T. (W/Op) Sgt. Woodrew, D. (F/Eng) Sgt. Woodrew, D. (F/Eng) Sgt. Willer, F. (R. C.) Sgt. Willer, F. (R. C.)	· .
Sgt. Woodrew, D. (F/Eng) Sgt. Woodrew, D. (F/Eng) Sighting T.E.A/C. Own Bombs seen to burst just to Mast of Sighting T.E.A/C. Own Bombs seen in target area at 00 41	
December of the control of the contr	
Sgt. Duncan; C. (M. U.) Huge explosion seen at 00 47 hours orange in colour.	hours
Huge explosion seen at 00 4/ nours orange In colours.	Tioux is
	4
A STATE OF THE STA	

PUBLIC RECORD OFFICE	1	2	3	4	5	6
AIR 27/661			1		2	
COPYRIGHT - NOT TO BE REPRODUCED PHOTOGRAPHICALLY	WITHOUT	PERMI	SSION	1		

TO SHIP	SECIDIONOCO)		1
	Sgt.Bourque,	A.	H.U.

.

OPERATIONS RECORD BOOK

ne no mi atmunu, martinen,

APPENDIX.....

FORM 541.


DETAIL OF WORK CARRIED OUT

By No. 78 Squadron Breighten.

SECRET

THE PARTY
S,
126
et
The second second
-
1
h.+
ht
7 .
Labo
ON STREET OF STREET
the same of the same of the same
hours

	PUBLIC RECORD OFFICE	1	2	3	4	5	6
AIR 27/66			L	1		2	1.1
COPYRIGHT - NOT TO BE	REPRODUCED PHOTOGRAPHICALLY	WITHOUT	PERMI	SSION			



DATE AIRCRAFT TYPE & NUMBE				Deser	1	IME	DETAILS OF SORTIE OR FLIGHT	REFERENCES.
DATE	Type & Number	CREW		Duty	Up	Down	DETAILS OF SORTE OR TOOM	
9/4/44	Halifax, 111.	F/L.Davies, D	. (Capt) Bombing	22 03	23 24		
W. (745) - 1463	L.V. 868.			Pilot)			Returned early owing to Pilots escape hatch blowing open,	
			(Nav.)				just after take off , All bombs jettisoned safe at furthest	
	Can			LILLE.			point reached 54 08N/01 5 m.	
		Sgt.Parton, W	. (W/Op	2)			- Porms Leagues 24 oct of 21 229	
	•		R.G.					
		Sgt.Firth. J	M.U.		tie te	100 100		
		Dge,FII wij		4				
-4.6.			· / .	N 2-24	22 10	02 24		
994/44	Halifax, 111.	Can. F/S. Webber, A	Capt) Bombing	22 10	02 24		
	L.V. 905.	Can.F/S.Harrison, W Can.Sgt.Northey, L	(Bomb) LILLE			The primary target was attacked and bombed at 00 42 hours.	
		Sgt.Cameron, D	· (W/Op	(<u>mms</u>			from a height of 15, 500 feet. Bombed centre of four Red	
	TACLE COLL		F/En				T.I.s. in bomb/sight, Large explosion seen in target area	
	Cen	Sgt.Fitzgerald, L					at 00 47 hours.	
	Cèn	Sgt.Steeves, R	. (M. U.	\$				
9/4/44	Halifax, 111.	Can.F/O.Hoffman, . W	. (Capt) Bombing	22 12	02 28		
	L.W.511.	P/0.Bell, W	· (Nav)					
		F/O.Collier, R	Bomb	LILLE			The primary target was attacked and hombed at 00 45 hours,	
		Sgt.Berker, J	· (W/Op		2		from a height of 15,000 feet. Cluster of Red T.I.s. in bomb/sight. Large Red explosion observed on leaving target	
		Sgt.Burns, H	· (F/En				area, 2-3/10 the thin cloud over target area with moderate	
1 - 1 - 1	Oan		. (R.G.				to good visibility.	
							· · · · · · · · · · · · · · · · · · ·	
10/4/44	He14 Por 444	F/O.Speller. J.	(cont)	Bombing	21 07	02 31		
10/4/44	L.W.515.	IP/O Kedwill H	(New)	000 managa ang m.T.			The second control of	
	201100100	E/L DalrymoleA.	(Bomb)	TERCNIER.			The primary target was attacked and bembed at 00 03 hours;	A
		Sgt. Nicholls. R.	(W/Op)				from a height of 9,500 feet. Target identified by Green8s	3
		Sgt. Hayward, A.	(F/Eng	}			T.I.s. and bombed on Mean point of Two Greens. Bomb bursts	
S. A			(R.G.)	male pyroli	Track!		seen during run up on target.	
		Sgt.Englefield, D.	(M.U.)					
		The second second	,		21 06	02 27		
10/4/44	Halifax 111	Aus.F/S.Buchanan,M.: F/O.Rayment, V.	MEST)	Bombing,			m	
	L.V. 815.	F/S_McKenzie. A.	(Bomb)	TERGNIER			The primary tagget was attacked and bombed at 00 03 hours.	•••••
		Sgt.Rice, : J.	(W/Op)				from a height of 9,000 feet. Target identified by Red and	
100		Sgt.Bailey. W.	FEED	}			Green T. I.s. Bombed one Red T.I. and bombing appeared	
No.			(R.G.)		1 3 3 5	1000	scattered.	
		Sgt. McCannon, K.	(M.U.)		······			
***************************************	•••••	•;			9 100 100 100 100 100 100 100 100 100 10			

FORM 541.

DETAIL OF WORK CARRIED OUT

By No 78 Squadren, Breighten,

SECRET

PAGE No. 346

FOR THE MONTH OF April 19 44

(*12761—9511) Wt. 22229—1124 70м 8/43 Т.S. 700

DATE AIRCRAFT CREW DUTY TIME UP DOWN DETAILS OF SORTIE OR FLIGHT REFERENCES.

APPENDIX 17 34

FORM 541

DETAIL OF WORK CARRIED OUT

By Ne 78 Squadron, Breighten,

SECRET

*12761-9511)	Wt. 22229-1124 70M 8/43	72	1		To		DETAILS OF SORTIE OR FLIGHT	REFERENCE
DATE	AIRCRAFT Type & Number	CREW		DUTY	UP	Down	DETAILS OF SOUTH ON A SOUTH	
0/1/12	Halifax,111.	F/L.Gordon-Davis, R.	(Capt)	Bembing	21 11	02 05	• • •	
0/4/44	L.V.916.	e-/e-mayandon- Wa	(2nd F	ilet)			The primary target was attacked and bombed at 00 02 hours,	
	Д. 4.5 100	Set Tomes. P.	(Nav)					een
		BIT TOTAL	(Bomb)	TERGNIER	0.00.00.00.00.00.00.00.00.00.00.00.00.0		- Dembod contra of 2 Greens and one Reu Late Mary	5
4 20	and the same of the	Set. Gillam. K.	(W/Op)				seen around T.I. which were well concentrated.	
		Sgt.Stark, J.	(F/Eng))			seen around 1.1. which have	
		Set Wanhon	(R.G.)					
		Sgt.Charles, E.	(M.U.)				1	
		CONTRACT OF THE					· · · · · · · · · · · · · · · · · · ·	
				30 (Fell)		00.07	The state of the s	
14/44	Halifax, 111.	Can.F/S.Christianson	(Capt) Bombing	21 14	02 23		
7.47.44X	W 7 557	Sot. King. C.	(Nav)		CALLED !		The primary target was attacked and hombed at 80 04 hours,	
21.00 M	Can	Sgt.Liston, J.	(Bomb.)	TERGNIER				
	Aus	W/O.Whelan. J.	(W/Op)		2000		from a height of 9,000 feet. Target Mean centre of Red T.T.s	•
		Set Davidson,	(F/Eng	·····			T-1-00 min vin vin vin vin vin vin vin vin vin v	
	Can	Sgt.Fleet. G.	(R.G.)					
		Sgt.Darani, B.	(M.U.)					
					01 07	02.08		
0/4/44	Halifax. 111.	Aus.F/L.McGregor, E.	(Capt)	Bombing	21.03	0200		
9.14.11	TV. 788.	Sgt. Horne, A.	2nd P	ilot)				
	Cen		(Nav)				The primary target was attacked and bombed at 00 63 hours,	
les Setter Lead		P/O Kirmer. J.	(Bomb)	TERGNIER	200 3			
		S.Smither, W.	(m/op)				Green T.I.s and visual means. Many bomb birsts seen around	
		P/O.Pattison, W.	F/Eng	5)			T.I.s.	
	Can	P/O.Stark, A.	(R.G.)				161606	
		F/O.Palmer, J.	(M.U.)	L				
***************************************		1.2				200000000000000000000000000000000000000	λ	•••••
				•••••	-		The second secon	
10/4/44	Halifax, 111.	P/O.Broadhurst, J	(Capt)	Bombing	21 00	02 01		
10/4/44	L.V. 869	E/A Sandana R	(Nav)				The primary target was attacked and bombed at 00 02 hours	
P. P. Service	2.1.00	Sot. Tamieson. J.	(Bomb)	TERGNIER			a late of a south of the transfer identified by Reu and	reen
		Set.Phillips. M	. (W/Op)				T.I.s. Seen to cascade, Many bomb burst s seen in target	
		Sat Larkworthy, G	· (F/Eng					
		Sgt.Evans, V	R.G.)			area,	
		Sgt.Freemantle, H	M.U.)				
	REPORT STATE	17.	1					1100
		λ			0: 10	00.00		
10/4844	Halifax, 111,		. (Capt) Bombing	21 10	02 06	the standard and hombed at 00 07 hours	S.
7.32.11	L.V. 915.	Sot-King.	(Nav)				The primary target was attacked and bombet by Rea and	reen
		Sgt. Pinkerton, F	. (Bomb	TERGNIER			T.I.s. and checked by H2S. T.I.s seem to cascade,	
		Sgt.Price, G	. (W/Op),			T.I.s. and checked by nab. T.I.S seem to cascade;	
		Sgt. Grompton, J	· (F/En			1		
APPLICATION (A)		Sgt.Reddington, J	. (R.G.					10
			. (M. U.)	SOUTH RESIDENCE OF THE PARTY OF	-0.00000 man 2000		
	A STREET,							
			100000		The state of the s			Province and the same

PUBLIC RECORD OFFICE	1	2	3	11	5	1
AIR 27/661	1.01	lar	1		2	11
COPYRIGHT - NOT TO BE REPRODUCED PHOTOGRAPHICALLY	WITHOUT	PERMI	SSION			



SETTING !	Aircraft				Desert	Ti	ME	DETAILS OF SORTIE OR FLIGHT	REFERENCES
DATE	Type & Number	CREW			Duty	UP	Down	DETAILS OF SOUTH ON TOTAL	
10/4/44		Can.F/L.Harris,	ř.	(Capt)	Bombing	21 13	02 24		
	L.V.939.	Sgt. Bowmen, F/S. Woodward,	Ť.	(Nav)	TIOT)			The primary target was attacked and bombed at 00 03 hours	
	Con	/S.Preece,	T	Bomb)	TERGNIER.			from a height of 9,000 feet, Target identified Red and G	reen
Table 200	· Calle	W/O.Harvey.	w.	W/OP				T. I. s. Own Bombs seen to hurst near Red T. I. No other	
		Sgt.Evans.	J.	F/Eng	(2)			results seen.	
		Sgt. Hamlyn,	E.	(R.G.)	L				
		Sgt.Carey-Wood,	D.	(M.U.)					
		Di-Liverson,	•			-		· · · · · · · · · · · · · · · · · · ·	
10/4/44	Halifax, 111/	F/O.McCartney			Bombing	21 724	02 19		
10.3	L.V. 795.	F/S.Brown,		(Nav)		22 200	The same of	The primary target was attacked and bombed at 00 04 hours,	
		F/O.Holgate,	N.	(Bomb)	TERGNIER,			from a height of 9,000 feet. Bombed on Red and Green	
Sec. 15. 15.		Sgt. altham,	J.	W/Op)	,			T.I.s. Results seemed fairly good, although T.I.s were	
		Sgt.Gibbs,		F/Eng				rather scattered.	
		Sgt.Bourque,		(R.G.) (M.U.)				~~~	
		Sgt. Jones,	G.	(1/1-0-)					
	•••••	, , , , , , ,						The same that th	
10/4/44	Halifax 111	F/O.Murray,			Bombing	2101	0212		
	L.V. 874.	F/S.Pierce,		(Nav)				The primary target was attacked and bombed at EXECUTIVE	
		F/O.Gooper,			·····TERGNIER			00 02 hours from a height of 9,500 feet. Bombed on Red and	1
	1 1 1 1 1 1 1 1 1 1 1 1 1 1 1 1 1 1 1	Sgt.Freer,		(W/Op)				Green T.I.s. Large red Explosion seen at 00 05 hours.	
•••••		Sgt.McIlroy,	M.	F/Eng	3)				
		Sgt.Wilson,	C.	R.G.					•••••
		F/O. Saunderson,	D.	(M.U.)					
······································		•						· · · · · · · · · · · · · · · · · · ·	
								3	•••••
10/4/44	Wall Par 444	F/S.Wilkinson,	÷	(Cont)	Bombing	21.04	02 14		
10/4/44	L.V.873.	F/Q.Bell,	Δ.	(Nav)		жыыгф			
	11. V e,0 ()e;	Sgt. Garraway.	P	(Bomb)	TERGNEER			The primary target was attacked and bombed at 00 05 hours,	
	Aus	F/S. Sampson,	F.	(W/Op)				from a heightof 9,000 feet. Target identified by Red and	
		Sgt.Fell,	J.	F/Eng	2)		ļ	Green T.I.s. Several bomb bursts seen in target area.	
	Can	Sgt.Dyment,	L	(R.G.)	1				
		Sgt. Bennett,	J.,	(M.U.)					
					•••••••••••••••••••••••••••••••••••••••			· · · · · · · · · · · · · · · · · · ·	
10/4/44	Halifax. 111.	F/L.Downs,	B.	(Capt)	Bombing	2116	01.59		•••••••
AND SECTION SECTIONS	L.V. 872.	Sgt.Dulson,			liot)			The primary target was attacked and bombed at 00 04 hours,	
		F/S. Hendry,	W.	(Nev)				from a height of 7.500 feet. Target identified by Red and	
		F/S. Sherwin,	A.	Domb)	TERGNIER			Green T.I.s. Several bomb bursts seen in target area.	
		T/S. Garget,	F.	W/Op)	1	Service Services	A TANADA MARKANIAN	NAME OF THE PROPERTY OF THE PR	
		Sgt.Jupp,		R.G.	§2				
	Aus	F/S. Joiner,		(M.U.)					

FORM 541.

.

DETAIL OF WORK CARRIED OUT

SECRET

PAGE No. 34)

(*12761-9511) Wt. 22229-1124 70M 8/43 T.S. 700

By No 78 Squadron Breighton,

FOR THE MONTH OF APRIL 19.44

 Date
 Aircraft Type & Number
 Crew
 Duty
 Time Up
 Down
 Details of Sortie or Flight
 References.

 10/L/44
 Halifax.111.
 1539682.F/S.Tait, .L. (Capt) Bombing
 21 09
 ...
 ...

 L.V.877
 1576122.F/S.Hewkins.V. (Nev.)
 ...
 ...
 ...

-	Sgt.Jupp,	G.	F/Eng	Ì
	W/O.Dawson,	R.	R.G.)	
	F/S. Joiner.	G.	(M.U.)	

By No 7. Schooling Professions

FORM 541.

DETAIL OF WORK CARRIED OUT
By No 78 Squadron Breighton,

SECRET

		200	DUTY		ME	DETAILS OF SORTIE OR FLIGHT	REFERENCE
DATE	AIRCRAFT TYPE & NUMBER	CREW	DUIY	UP	Down		
10/4/44	Halifax, 111.	1539682.F/S.Tait, L.	(Capt) Bombing	21 09		·	
	T TT 077	1576122.F/S. Hewkins, V. R130225.W/O. Wetherby, L.	-Nav-			CO C	
		WEESTOOTSOT KEENAN. W.	(W/CO)			the second secon	
		4590321 Set Smith. W.	(F/Eng)			MISSING.	
	Ang.	Rot Rudd. AL18303. R.	(R.G.)				
		1570906.Sgt.Graham, R.	(M.U.)				
				04.00	00.01		•••••
0/4/44	Halifax, 111.	F/S.Gill, R. (Oap	t) · Bombing	21 20	02 04		
	T: V-876	F/S.Flint, G. (Nav	7			The primary target was attacked and bombed at 00 02 hours,	***************************************
	Can		b) TERGNIER			a height of 0 500 feet. Rombed on Red and Green T.1.5	
		Sgt.Eakin, D. (W/O	P)			Two sticks of bombs seen to fall across Green T.I.s.	
	·······	Sgt. Woodrow, D. (F/E Sgt. Willer, F. (R. G	4187				
		Sgt.Miller, F. (R.G. Sgt.Dumoan, C. (M. W.					
	***************************************	- DE centitions.					
/4/44	Halifax, 111,	F/L.Davies, D. (Can	ot) Bombing,	21 19	02 10		
444	L.V. 868.	P/O.Spence. V. (Nav	r)			The primary target was attacked and bombed at 00 04 hour s	4
NET PINE	Can	F/O.McNabney, J. (Bom	b) TERGNIER.			from a height of 9,500 feet, Target identified by Red and	•
		Sgt.Parton, W. (W/C	(qt			Green T.L.s. Many bomb bursts seen in target area.	·
		Sgt.Cadman, A. (F/E	mg)	••••••			
	AN INTERNATION OF	Sgt.Lillico, G. (R.G	•}	1111			•••••
		Sgt.Firth, J. (M.).)				
3.8.00	*						
000/44	Halifax, 111,	Can. F/S. Webber, A. (Car	ot) Bombing	21 26	02 33	1	
	T. V. 905.	Can Sot Harrison, (Nav	7). ,			The primary target was attacked and bombed at 00 03 hours	
	Can	KINGARALITA I	b) TERGNIER.			enem a height of 9 000 feet. Bombed on Green and Red T.L.	i.
	W. C.	Sgt.Cameron, D. (W/C		55-22-52-52-53-5		Large explosion seen at 00 15 hours in target area.	
		Sgt. Walker, W. (F/	sng)				
	Can	Sgt.Fitzgerald, L. (R.	r• (
	Çan	Sgt.Steeves, R. (M.	.,	-			
0/1/11	Halifor 444	Can.F/S, McLear, M. (Can.F/S,	apt) Bombing	21.22	02 21		
0/4/44	T. V. 957	IM Evens. C. (NE	(.V.)	-		The primary target was attacked and hombed at 00 02 hours,	
	Can	Set Kelley S. (Bo	mb) TERGNIER			energy had ght of 0 200 feet. Target identified by Red and	
	Can		(Op),			Green T.I.s. Several bomb bursts seen as Aircraft was	
		sgt. White, W. F	Eng)	***************************************		leaving target area.	
	Can	W/O.Woods, E. R	.G. (Tourist or 20.0 or 2006	
		Sgt.Angus, H. (M	.0.7				
444	*						
					-		
THE .		Line See Alexander					
			The state of the s				

PUBLIC RECORD OFFICE	1	2	3	4	5	6
AIR 27/661	3.63	Lri	1		2	1.1
COPYRIGHT - NOT TO BE REPRODUCED PHOTOGRAPHICALLY	WITHOUT	PERMI	SSION			



	AIRCRAFT				D	Tr	ME	DETAILS OF SORTIE OR FLIGHT	REFERENCE
DATE	Type & Number	Crew			Duty	Up	Down	DETAILS OF SORTE ON LEGIT	
10/4/44	Halifax, 111.		W. (Capt)	Bombing,	21 17	02 29		
	L.W. 524.	P/Q.Beil; F/Q.Collier,	D.	Nav) Bomb)	TERGNIER			The primary target was attacked and bombed at 00 05 hours,	
		Sof Borker	7.1	W/Op)	•••••	·		from a height of 9,000 feet. Target identified by Red and	Green
		Sgt. Burns.	H. (F/Eng)			T. I. s. Bombed on cluster of Red T. I. s. Several bomb bursts	
		Sgt.Marley,		R.G.)	Annual Inches			seen in target area. No cloud over target area, but visibil	ity
	Can	Sgt.Laing,	R. (M.U.)				marred by ground haze;	
10/11/21									
18/4/44	Halifar 111	S/L.Kentish,	J. ((Capt)	Bombing	21 15	02 24		
0 4 44	L.V. 815.	Sot. Westley.	TE-1	New)					
		F/O.Griffiths	L	Bomb)	TERGNIER			The primary target was attacked and bombed at 23 38 hours.	
		Sgt.Wigglesworth,	E.	(W/Op)				from a height of 15,000 feet. arget identified by Red and	
		P/O.Beswick	A.	F/Eng				Green T.I.s. Bombed centre of two clusters of mixed Red er	id
				R.G.				Green T.I.s. running North and South. Several bomb bursts	
		Sgt. Hawksford,		Me Ue	•••••			seen believed, fairly weal concentrated.	
1.00									
18/4/44	Halifax, 111	F/L.Gordon-Davis,	R. ((Capt)	Bombing	21 01	01 20		
744	L.V. 916.	Can P/O. Bentson, .	M.	2nd	ilot)				
		Sgt.Jones.	P.	(Nav)					•••••
		Sgt.Laws,	C.	Bomb)	TERGNIER			The primary Marget was attacked and bombed at 23.34 hours	,
				(W/Op)				from a height of 45,000 feet, Target identified by Red T.	I.
	ing.			Eng)				Bombed salvoe of Red and Green T.I.'s To early to seem results.	
				R.G.				results,	
		Sgt.Charles,	E.	(M.U.)					
18/4/44	Halifax,111	Cam. F/S.Christian	son.	(Capt) Bombing	21 23	01 51		
7 7	M. 2.557	Sgb.Kingy	· G ((Wav)					
	Can			Bomb)				The primary target was attacked and bombed at 23 38 hours.	
		F/S.Hale,		W/Op)				from a height of 15,000 feet. Target identified by Red and	
	•			F/Eng	3)			Green T.I.'s, Bombed large cluster of T.I.s. on instruction	ns
	3132.20			R.G.)				from M.C. Many bursts seen in target area of T.I.s. Raid a appeared highly concentrated.	
	· Cen	Sgt.Fleet.	.e.la.	M.U.)				appeared ingrif concentrated.	
18/4/44	Halifax,111.	F/L. Watson,	J. (Capt)	· Bombing	21 00	01 06		
	L.V. 820.	F/O. Burgess,	E.	vav)	·				
		P/O.McKenzie,	₩. (Bomb)	TERGNIER			The primary target was attacked and bombed at 23 33 hours,	
		P/O. Harrington,	R.	V/Op)	1			from a height of 13,500 feet. Target identified by Red and Green T.I.s. and Bowhed on same, Landed at MANSTON on ret	
		F/O.Clayton		F/Eng	J			owing to Starboard Inner Engine being U/S. Weather slight	Ca'lt
AVE PE	· · · · · · · · · · · · · · · ·	P/O. Woodward, Sgt. Hannay,		R.G.)				hase visibility good:	
	A	- Denemary -	304.4	-00.7					
				1					

DETAIL OF WORK CARRIED OUT

By No 78 Squadron Breighton,

SECRET

PAGE No. 348

(*12761-9511) Wt 20029-1124 70M 8/43 T.S. 706 (*13799-9511) Wt 44067-3384 150M 1/44 T.S. 700

DATE	AIRCRAFT	Crew		-	TIME	19.44.	
	TYPE & NUMBER	& Number Crew Duty	DUIY	UP	Down	DETAILS OF SORTIE OR FLIGHT	References.
18/4/44	Halifax, 111.	AUS.F/S.Buchanan, M.	(Capt) Bombing	21 20	01 33		

FORM 541.

0

DETAIL OF WORK CARRIED OUT
By No 78 Squadron Breighton,

SECRET

PAGE No. 348

(*12761-9511) Wt. 22229-1224 70M 8/43 T.S. 700 (*13700-9511) Wt. 44067-3384 150M 1/44 T.S. 700 FOR THE MONTH OF APRIL 19 14.

DATE	AIRCRAFT	Crew		Dury	1	IME	DETAILS OF SORTIE OR FLIGHT	REFERENCE
DATE	Type & Number	CREW		Doll	UP	Down	DETAILS OF SORTE OR PLIGHT	KEPEREN
				t) Parkina	21 20	01 3	3	Bh. L.
18/4/44	Halifax, 111.	AUS.F/S.Buchanan,	M. Luap	t) Domorrig	21 20	01)		
	L.V.869.	F/O Rayment,	D. Nav	b) TERGNIER			The primary target was attacked and bombed at 23 35 hours,	
		Sgt.McKenzie,	A. Bom	TREGNIAR			from a height of 15,000 feet. Target identified by Red and	
			J. W/O	p),			green T.I.s. markers. Bombed East of Greens as ordered by	
			W. FE		•••	·	M.C. P.F.F. was well concentrated.	
	11 11 11 11 11 11 11 11 11 11 11 11 11		J. R.G	• {			Miles Title: Man mott consent acce.	
6/4/141	THE STATE OF STATE	-Sgt. McGarmon,	J. (M. U	•)	34.50	1		
2/1./11	Halifax, 111,	E/S Carter	A. (Can	t) Bombing	21 10	01 36		
8/4/44	L.V.915.	Sgt King,	D. (Nav	1, 2				
	D. V. 915.	Sat Pinkerton	F (Bom	b) TERGNIER			The primary target was attacked and bombed at 23 34 hours,	
		Sgt.Price,	G. (W/O				from a height of 15,000 feet. Target was identified by Red	••••••
		Sgt.Crompton,	J. (F/E	ng)		Language Language	and Green T.T.S. Bombed large cluster of mixed Red and Gree	n
			J. (R.G			1	seen to cascade. Many bomb bursts concentrated in T.I. area.	
		Sgt.Raynes,	S. (M. U	٠.(M.C. great assistance.	
			O. CHILL	• /				
A. Lake								
18/4/44	Haliford 111	Can.F/L.Harris,	F (Can	t) Bombing	21 05	01 57		
10/4/44		Aus.P/O.Jackson,	c (ond	Pilot)				
		F/S. Woodward.	J. (Nav	1	1-			
		F/S.Preege,	T. (Bom	b) TERGNIER				
	Cart	W/O.Hervey.	W. (W/O	2			The primary target was attacked and bombed at 23 39 hours,	
	1925	Wy GENERALLY STATE	A. (F/E	57			from a height of 15,000 feet. Target identified by Red and C	reen
			E. R.G				T.I. Markers. Bombed on Red and Green T.I. markers, P.F.F.	
			D. (M. U			000000000000000000000000000000000000000	very concentrated and appeared to be in the right place.	
0.00		Sgt.Carey-Wood.	D. (M. 0	• /				
			- 10	L) D-1/	21 02	01 30		
18/4/44			S. Cap	t) Bombing	21 02	01 30		
	L.V. 796.		H. Czna	Pilot)		00-110-5/64/10/00/2010		
			W. (Nav)			The primary target was attacked and bombed at 23 35 hours;	
		F/O.Officer,	H. Bom	b) TERGNIER			from a height of 15,000 feet. Target identified by Red and	
		Sgt.Wright,	c.(w/o	p)			Green markers, and bombed concentration of same, Large	
	13 A 60 1 1 1 1		R. (F/E				explosion lit up Marsh alling yard at 23 36 hours. Tales.	
			E. (R.G			***************************************	well concentrated.	
	Can _e	/S.Bongard,	K. M.U	•)			Well concentrated	
			- 6.		0, 11	04.10		
18/4/44	Halifax, 111,			t) Bombing	21 11	01 42		
			H. (Nav				The primary target was attacked and bombed at 23 37 hours,	
				b) TERGNIER			from a height of 14,700 feet. Target identified by white	
		gt. Nicholls,	R. (W/O	p)			iron a neight of 14, /00 feet, larget identified by white	
			A. (F/E				flares seen first followed by Red and Greens. Ordered by M.C. to bomb East of Red and Greens. P.F.F. fairly we'll	
IST TO SERVICE	THE CALL THE STATE OF		A. (R.G		1 3 2	F. CA T 5		
******************		gt.Englefield,	D. (M. U	.)		•••••	concentrated.	
avez l	The Paris of Hall Street	E E	1	11.9			THE PARTY OF PERSONS AND RESIDENCE AND RESID	ಲಾ
		•••••				••••••		—
					1			

	PUBLIC RECORD OFFICE	1	2	3	4	5	12.9
Reference:-	2.00	1 1		- 1	1		
AIR 27/66	31						
		LIII	LIL		LLL	11	11
COPYRIGHT - NOT TO BE	REPRODUCED PHOTOGRAPHICALLY	WITHOUT	PERMIS	SION	11-11-11		



	AIRCRAFT			DUTY	Ti	ME	DETAILS OF SORTIE OR FLIGHT	REFERENCE
DATE	TYPE & NUMBER	Crew		DUTY	UP	Down	DETAILS OF STATE OF STATE	
18/4/44	Halifax.111.	P/O.Boswell, J	(Capt)	Bombing	21 03	01 3 9	e disconstruire de la computation della computat	
		Set Crosby. F	(Bomb)	TERGNIER			The primary target was attacked and bombed at 23 32 hours, from a height of 15,000 feet. Target identified by Red and	
	2*A*387*	Sgt. Holcombe,	(F/Eng)			Green T.I. markers, and bombed on same. P.F.F. markers	
4-0-0-0-0-0-0-0-0-0-0-0-0-0-0-0-0-0-0-0			(R.G.) I. (M.U.)				very concentrated.	
18/4/44	Halifax.111.	F/C.McCartney, J	(Capt)	Bombing	21 07	01 49		
74	L.V.958.	F/O. Helgate, I	1. (Wav) 1. (Bomb) 1. (W/Op)				The primary target was attacked and bombed at 23 34 hours, from a height of 17,000 feet. Target identified by Red and Green T.I. markers and visually bff XINEX, Canal. Bombed	
	· · · · Can	Sgt.Bourque.	L (F/Eng L (R.G.)				on Red and Green T.I.s.	
8/4/44			I. (Capt)	Bombing	21 09	02 01		
	L.V.873.	Sgt. Garraway, F/S, Sampson, F	Bomb) (W/Op)				The primary target was attacked and bombed at 23.35 hours, from a height of 15,000 feet. Target identified by Red and freen T.I.s. Bombed large cluster of mixed Red and Green	J.SHIV
	Cay	Sgt.Dyment, I	(R.G.)				as instructed by M.C.	
10.70		<u> </u>						
8/4/44	Halifax, 111, L, V, 872 Aus	F/S.Pattle. H	(2nd P	Bombing ilot)	21 1/12	01 19		•••••
	N.	Z.F/S. Hendry, I F/S. Sherwin, I	V. (Nav)	TERGNIER			The primary target was attacked and bombed at 23 33 hours, from a height of 15,500 feet, Target identified by ed and T.I.s. also H2S. Check, Bombed salve to South as instructed	Green
		W/O.Dawson, I	(1.G.)				from M.C. Pany bomb bursts seen in T.I. area.	
8/4/44	Halifax, 111.			Bombing	21 z22	02 03		
	L.K. 849. Ca	n.Sgt.Barbourd,	J. (Nev.) J. (Bomb) V. (W/Op)				The primary target was attacked and bombed at 23 35 hours from a height of 15,000 feet. Target identified by Red and Green W. I. maylene Bombed cluster of T. I.s. Reds in bombe	
	2******	Sgt. Jones,	R.G. L.R.G.	<i>l</i>			Green T.I. markers, Bombed cluster of T.I.s. Reds in bomb/ sight. Many bomb bursts seen in T.I. area.	
						1		

FORM 541.

(*12761-9511) Wt. 22229-1124 70M 8/43 T.S. 700 (*13799-9511) Wt. 44067-3384 150M 1/44 T.S. 700 DETAIL OF WORK CARRIED OUT

By No 78c Squadron Breighton

SECRET

PAGE No. 349

FOR THE MONTH OF APRIL 19 11.

DATE	AIRCRAFT	Crew	Duty	T	ME -		
	Type & Number		2011	UP	Down	DETAILS OF SORTIE OR FLIGHT	References.
18/4/44	Halifax,111.	F/S.Gill, R.(Capt) Bombing,	21 18	01 44		

FORM 541.

DETAIL OF WORK CARRIED OUT

By No 78c Squadron Breighton

By 10 70 housdron, Brei Sters

SECRET

PAGE No. 349

(*12761-9511) Wt. 2229-1124 70M 8/43 T.S. 700 (*13799-9511) Wt. 44067-3384 150M 1/44 T.S. 700 FOR THE MONTH OF APRIL 19 1/2

	AIRCRAFT			Tr	ME		D
DATE	Type & Number	CREW	Dury	UP	Down	Details of Sortie or Flight	References.
18/4/44	Halifax,111.	F/S.Gill, R. (Ca	pt) Bombing,	21 18	01 44		
	Can	F/S. Saunders. J. (Bo	mb) TERGNIER			The primary target was attacked and bombed at 23 36 hours,	
		Sgt. Eakin, T. (W/	Op) Eng)			from a height of 15,000 feet. Target identified by visual of marshalling yards and Red and Green T.I.s. Bombed accord	ing
		Sgt.Miller, F. (R.	G.)			to instructions from M.C '	
	24.00	Sgt.Duncan, C. (M.	U-)				
18/4/44		Aus.F/S.Claes, L. (Cap	pt) Bombing	21 17	01 55		
	L.V. \$68.	F/O.Daw, C. (Na Sgt.Gayler, K. (Bo	v.) mb) TERCNIER			The primary target was attacked and bombed at 23 35 hours,	
		Sgt. Hayes, A. (W/C	Op)			from a height of 15.100 feet. Target identified by T.I. Gree	n
		Sgt. Harrison, S. (F/1) Sgt. Drewett, A. (R. (Eng)			and salvoes of Red and Greens, Bombed on Red and Green as directed by M.C.	
		Sgt. Barle, C. (M.)	J.)	-		• • •	
18/4/44	Haligax.lll.	Sgt. Hood, C. (Capt Sgt. Watt, J. (Nav	t) Bombing,	21 26	02 06		
	L.W.520,	P/O Goddard H. (Bonk) TERGNIER.			The primary target was attacked and bombed at 23 36 hours	
		Sgt, Shaiman, L. (W/On	2)			from a height of 15,000 feet. Target identified by Red and Green T.I. Bombed one Red T.I. in Bomb/sight as instructed	
		Sgt.Steel. H. (R.G.	.)			By M.C.	
	P'Atolet	Sgt. Sheerin, F. (M. U.	.)				
			•				
18/4/44	Halifax, 111,	F/S. Wilson, E. (Capt F/O. Peterson, S. (Nav)) Bombing	21 14	01 26		
		F/S.Chisholm, J. (Bonit	TERCHTER			The primary target was attacked and bombed at 23 34 hours, from a height of 15,000 feet. Target identified by Red and	,
		Sgt.Henderson, J. (W/Or F/LePetrie, D. (F/Er	20)			Green T.I.s. and bombed five Red seen in cluster, attack	
		Sgt.Butler, G. (R.G.	5			appeared concentrated.	
1111	, . Çan	Sgt.Le-Blanc, T. (M. U.)				
18/4/44	Halifax, 111.	Sgt.Prince, M. (Capt) Bombing	21 21	02 09		
	L.V.511.	F/O.Nelson, L. (Bomb Sgt.Waddell, M. (Nav)	TERGNIER			The primary target was attacked and bombed at 23 43 hours,	
		Sgt. Nicholson, D. (W/oF	4		STOTE STATE OF	from a height of 15,000 feet. Target identified by Red and	
		Sgt.Butler, C. (F/Er Sgt.Raper, S. (R.C.	β <u>)</u>			Green T.I.s. and bombed to East of cluster of Reds as ordered by M.C. One large fire seen in target area,	
		Sgt.Duncan, J. (M. U.					
100 pt 100 pt					101 100		
JAVAA		C					. 5 <u>.</u>

PUBLIC RECORD OFFICE	1	2	3	4	5	
AIR 27/661			\perp		\perp	_
COPYRIGHT - NOT TO BE REPRODUCED PHOTOGRAPHICALLY	LI LI	111	1 1	Ш	1 2	Ш

PUBLIC RECORD OFFICE	1	2	3	14	5	6
Reference:-						
AIR 27/661			1		2	
- Marie De - Caral de Marie de						11
COPYRIGHT - NOT TO BE REPRODUCED PHOTOGRAPHICALLY	WITHOUT	PERMIS	SION			

1			September 1	Ti	ME	DETAILS OF SORTIE OR FLIGHT	
DATE	AIRCRAFT Type & Number	CREW	DUTY	Up	Down		
	Halifax, 111.	s-t Bishards D. (Capt)	Bombing.	21 21	01 16		
10/4/44	Halifax.111.			·		The primary target was attacked and bombed at 23 18 hours,	
	Lowe 515 Cane	E (Bomb)	OTTIGNIES.	1		The primary target was attacked and builded by white- from a height of 43,900 feet, arget identified by white-	***************************************
	Carre	Sgt.Barber, W. (W/CP) Sgt.Bennet, T. (F/Eng		1		taliminoting flares and Red 1.1. markets	
		Sgt.Bennet. T. F. Eng	()			of red T.I. markers on ground.	
	***************************************	m L Transmin Carl Haliza				01 200 -1-1	
		Sgt.Jones, G. (M.U.)					1000
	E.V. 511.	Common Trine IV		E	occupación de la		
art with work				21 14	01 26		
0/4/44	Halifax, 111.	S/L.Kentish, J. (Capt)	Bombing	21 14		2.2.3.3 at 23.48 hours.	
0/4/44						The primary target was attacked and bombed at 23 18 hours,	
		F/O. Griffiths, L. (Bomb)					
		F/O.Griffiths, L. (Bomb) Sgt.Wiggleworth, (W/OP)	OPTIGNIES.			Green T.I.s. and Red T.I.s. Bombed on Red T.I.s. seen to	v.
and the second		TOT. Petrice. Dank Attends	L		·····	coscode at 23 18 hours, Flares well concentration	,
		Sgt.Welbourn, N. (R.C.)				lines seen lit up by flares.	
		Sgt. Hawkeford, E. (M. U.)	***************************************				
2 1 1 1	1 1 1 1 1 1 1 1						
		7 7 7 7 7 7 7 7	Dombing	21 13	01 14		
0/4/44	Halifax, 111.	F/L.Gordon-Davis, J(Capt) Sct. Jones P. (Nay)	DOMOTILE		 	the sleed and howhed at 23 18 hours.	
	L.V.916.		OTTIGNIES			The primary target was attacked and bombed at 23 18 hours, from a height of 14,200 feet. Target identified by white	······
						from a height of 14,200 feet, larger and Green T.I.s. Bomber illuminating flares followed by Red and Green T. I.s. Bomber illuminating flares followed by Red and Green T. I.s. Bomber	1
		F/S.Gillam, K.(W/Op) Sgt_Stark, J.(F/Eng	1		.,	on M.C.s. instructions two red T.I.markers seen to cascade	1
		Sgt. Stark, J. (F/Eng Sgt. Wanban, C. (R.C.)	,			on M.C.s. instructions two red 1.1.	
						at 23 18 hours.	
		Sgt. Harmay, L. M. U.)					
A. A. A.		3					1
	77.74.0au 444	can F/S Christianson, (Ca	pt) Bombing	21 26	01 03		
20/14/14	M. Z. 557.	Sgt.King, G. (Ne.v)				The primary target was attacked and bombed at 23 18 hours	8
Maria de	M. Zegoole	Sgt.Liston, J. (Bomb)	OTTICNIES				
		DataHole. A. W/UD.		1		from a height of 14,000 leads 12 groups of Red	
		-Rot Davidson D. (F/Eng	5)			m T a Buildings seen Visually by light of photo	
	Can	Bot.Fleet. J. (R.G.				after bombs were released.	-
		Sgt Darani, H. (H. P.				41 002 0 000	
		, , , , , , , , , , , , , , , , , , , ,					
1000		Sot. Hood. C. (Capt	Bombing	21 24	01 33		
20/4/44	Halifax. 111.					The primary target was attacked and bombed at 23 19 hours,	
	L.V.788.	T/O coddard. H. (Bomb) OTTIGNIES				
		Sat Shaiman. La (W/OD)				
		Sgt. Allan, H. (F/En	g)			warning flares and the little and the T.I.s. P.F.F. two ordered A/C to bomb between two Red T.I.s. P.F.F. two	
······	•••••	Set Steel. H. (R.G.)		7	minutes late.	
		Sgt. Sheerin, B. (M. U.	}			- HILLIANGO-MATOG	

		· · · · · · · · · · · · · · · · · · ·					
State St.							
		***		27 1 27 1			

FORM 541.

DETAIL OF WORK CARRIED OUT

By NO 78 SQUADRON, BREIGHTON,

SECRET

PAGE No. 350

(*12761-9511) Wt. 2229-1124 70M 8/43 T.S. 700 (*13799-9511) Wt. 44067-3384 150M 1/44 T.S. 700

FOR THE MONTH OF APRIL 19 14.

DATE	AIRCRAFT	Crew	Duty	Tı	ME	DETAILS OF SORTIE OR FLIGHT	Регерристе
2	Type & Number	CAE.	Dorr	UP	Down	DETAILS OF SORIE OR PLICAL	REFERENCES
20/4/44	Halifax.111.	Aus.F/S.Buchanan, F. (Ca	apt) Bombing	21 16	01 35		1 250

FORM 541

DETAIL OF WORK CARRIED OUT

By NO 78 SQUADRON, EREIGHTON,

SECRET

Page No. 350

(*12762-9511) Wt. 22229-1124 70m 8/43 T.S. 700 (*12799-9511) Wt. 44067-3384 150m 1/44 T.S. 700 FOR THE MONTH OF APRIL 19 14:

DATE TYPE & NUMB		Crew			DUTY		IME	DETAILS OF SORTIE OR FLIGHT	REFERE
DATE	Type & Number	ORBH			2011	UP	Down		
20/4/44:	Halifax, 111.	Aus.F/S.Buchanan, F/O.Rayment,		Capt)	Bombing	21 16	01 35		
	L.V. OD.Q.	F/S.McKenzie,	A. (Bomb)	OTTIGNIES.			The primary target was attacked and bombed at 25 17 hours, from a height of 14,000 feet, Target identified by Red and	
		Sgt.Rice, Sgt.Bailey,	W. (W/Op) F/Eng	1			Green T.I.s. Red T.I. in Bomb/sight. 1X 1,000 lb M.C. hung	
		Sgt. Harmer,		R.G.)	······································			up over target area and jettisoned safe at 23.54 hours.	
		Sgt. McCannon,		M.U.)					
20/4/44	Halifax.111.	F/S.Carter.			Bombing	21 19	0106		
4.5	L.V.915.	Sgt.King,		Nav)				The primary target was attacked and bombed at 23 18 hours,	
		F/S.Pinkerton,			OTTIGNIES			from a height of 14,000 feet. Target identified by Red and	
		Sgt.Price,	G. (W/Op)				Freen T. I.s. Red T. I. in bomb/sight as indicated by Master.	
		Sgt.Crompton, Sgt.Scott,		R.G.)	.7			Bomber, Reds Well concentrated, Green somewhat scattered	
		Sgt. Raynes,		L.U.)				to West. Most of bomb bursts observed near Reds 1 X 500 lb	
		Dguaranes,						hung up over target area and was jettisoned at 23 48 hours.	
		,							
20/4/44	Halifax, 111.	Can.E/L.Harris,	F. (Capt)	Bombing	21 09	01 00		
	L.V.939.	F/S. oodward,	J.	Nav)				m	
	Can	F/S.Preece,	Lin.	Bomb)	OTTIGNIES.			The primary target was attacked and bombed at 23 18 hours, from a height of 14,500 feet. Target identified by illumin	t
		W/O. Harvey,	17.	F/Eng				flares and Red T.I.s. Bombed middle of two Red T.I. as dir	ected
	Her.	Bgt. Hamlyn,	Tr.	R.G.)			***************************************	by Master Bomber. Good concentration og bombing as T.I.s.	
		Sgt. Carey-Wood,	-D-1	M.U.				went down.	
		agoiour oy - neous							
20/4/44		F/L.Bennett,	s. (Capt)	Bombing	21 11	01 40		
	L.V. 796.	Sgt.Brocker,	Ģ. (2nd P	ilot)				
		P/O.Gorley,		Nav)				m	
		F/O. Officer,	H.	Bomb)	OTTIGNIES			The primary target was attacked and bombed at 23 20 hours, from a height of 12, 500 feet. Target identified by Red T.I.	
		Sgt.Wright,		W/Op)	١			s. Bombed on Two Red T.I.s. on ground on instructions of	• 4
		Sgt. Hawthorne,		F/Eng	,			Master Bomber. Bomb bursts and exolosions seen through T.I.	
-		F/S.Bongaerd,	K	R.G.) M.U.)		0.0000		markers. T.I.s. were accurate.	
50 7 77	- Oan	F/U.Doligaeru,					***************************************		
20/4/44	Halifax, 111.	F/O.Speller.	T. (Capt)	bombing	21 06	01 23		
	L.V. 795.	P/O-Kadwell.	'H.'(Nav)					***************************************
		F/L.Balrymple:	A. (Bomb)	OTTIGNIES			The primary target was attacked and bombed at 23 18 hours.	
	•••••••••	Sgt. Nichols,	R. (W/Qp) F/Eng				"rom a height of 13, 800 feet. Target identified by Red T.I.	
		Sgt. Haywood,	.A. (F/Eng)			markers, white illuminating flares and Green T.I.s. Bombed	
		Sgt.Line,	A. (R.G.)				on single Red T.I. marker on instructions from Master Bomber	•
120/07		Sgt/Endlefield,	D. (M.U.)			••••••	TI.s. appeared scattered over Target area.	
									ಲ್
CONTRACTOR OF THE PARTY OF THE				L					

	PUBLIC RECORD OFFICE	1	2	3	4	5	6
AIR 27/6	61			1		2	
COPYRIGHT - NOT TO	BE REPRODUCED PHOTOGRAPHICALLY	WI THOUT	DEBUIC	111			11

PUBLIC RECORD OFFICE AIR 27/661 COPYRIGHT - NOT TO BE REPRODUCED PHOTOGRAPHICALLY WITHOUT PERMISSION

DATE AIRCRAFT		CREW		DUTY	Тиме		DETAILS OF SORTIE OR FLIGHT	REFERENCE
DATE	Type & Number	CREW		DOLL	Up	Down	DETAILS OF SORTE OR PERSON	Marin edit
20/4/44	Halifax, 111.	P/O.Boswell,	J. (Capt)	Bombing	21 07	01 42	to. Of termion to abstell event farries arens	
	L.V.901.	F/S: Steel, Sgt:Crosby,	C. (Nav) R. (Bomb)	OFFIGNIES.			The primary target was attacked and bombed at 23 20 hours,	
		Sgt. Herring,	R. (W/Op)	VA	-		from a height of 15,000 feet. Target il dentified by Green	
		Spt. Holoombe	J. (Freng)			warning markers, Red T.I.s. and H2S check. Master Bomber	
	Car	Sgt.McCullough,	T. R.G.		1000	C Sequences	Ordered A/C to bomb the Southerly Red T.I.	
		ogorous voices	11 (11 00)					
20/4/44		F/O.McCartney,	J. (Capt)	Bombing	21 05	01 20	UNICEPOLICE AT 1 TO SEE OF SUPPLEMENTS	
	L.V. 958.	F/S.Brown, F/O.Holgate.	N. (NEV)	OTTIGNIES.			The primary target was attacked and bombed at 23 18 hours,	
		Sgt. Waltham,	J. (W/Op)	OTTEGRITIO.			from a height of 14,000 feet. arget identified by Red T.I. Bombed between two clusters of Red T.I.s as instructed by	В•
		Sgt.Gibbs.	H. (F/Eng)			Bombed between two clusters of Red T.I.s as instructed by	
	Car	Sgt.Bourque,	T. (R.G.)				Master Bomber.	
		Sgt.Skeat,						
ACTE 301	*****	-/- V	- (C .)	D	21 12	01 30		
20/4/44	L.V.873.	F/S. Wilkinson, F/O. Bell.	A. (May)	Bombing	21 12	01 30		
	2.1.010	Bgt Garraway,	D. (Bomb)	OTTIGNIES,			The primary target was attacked and bombed at 23 19 hours,	
	Aus.	F/S. Sampson,	F. (W/Op)				from a height of 14,000 feet. Target identified by Red and	est per
	Cor	Sgt.Fell, Sgt.Dyment,	L. (R.H.))			Green T.I.s. Bombed on centre of two Red T.I.s. as instructed by the Master Bomber.Good concentrateion of Red T.I.s.	VICTOR.
	Property and the second	Sgt. Bennett.	A. (M. U.)				P.T.F. two minutes lates	
	DELETA NO.					mi mo		
20/4/44	Halifax. 111.	F/L.Downs,	B. (Capt) H. (2nd P)	Bombing	21 17	01 12		
	L.V. 872. N.	Z.F/S.Hallam,	H. (2nd P)	Liot)				
	N.	F/S. Hendry, F/S. Sherwin,	W. (Nav)	OTTIGNIES.			The pprimary target was attacked and bombed at 23 19 hours,	
		F/S.Garget,	F. (W/Op)	OTTIGNING.			from a height of 14,000 feet. Target identified by ed T.I.	S.
		Sgt.Jupp,	F. (W/Op) G. (F/Eng)				Bombed to S/B of Red T.I.s. as instructed by Master Bomber,	
	AUS.	W/O.Dauson,	R. (R.G.) F. (M.U.)	Energy IV			Concentrated bombing on T.I.s.	
	AUS,	F/S.Joiner,	F. (M. U.)					
A 7. 7. 1		, , ,	- (0 ()					
20/4/44	Halifax, 111.	F/S.G111,	R. (Capt)	Bombing	21 15	01 44		
		F/S. Saumders,	J. (Bomb)	OTTIGNIES.			The primary target was attacked and bombed at 23 24 hours,	
		Set Eakin	T. (W/Op)				from a height of 14.800 feet. Target identified by Red and	***************************************
		Sgt. Woodrow,	P. (F/Eng) F. (R.G.)	(Green T.I.s. One Red T.I. in Bomb/sight . T.I.s. strung out North to South with Red in North.	
		Sgt.Duncan.	C. (MIU.)	A COLUMN TO SERVICE SE			not on to bottom when you his not one	
solot yh	Dallaters (17).	tud 3/S Becommen) Segmen	SI IR	01 22		
	THE STREET	Carre		0102	123	93.742	Survive to sokim on surviv	Testing the

DETAIL OF WORK CARRIED OUT

By NO 78 SQUADRON BREIGHTON.

SECRET

PAGE No. 35/

(*12761-9511) Wt. 12219-1124 70M 8/43 T.S. 700 (*12799-9511) Wt. 44067-3384 150M 1/44 T.S. 700

FOR THE MONTH OF APRIL 1944

DATE	AIRCRAFT TYPE & NUMBER	CREW	Dury	T	IME	经济发生的	PARTICIPAL ST
	- TIL & HUMBER			UP	Down	DETAILS OF SORTIE OR FLIGHT	REFERENCES.
4 4.	The second second					THE PARTY OF THE P	or other Designation of the last of the la

FORM 541

DETAIL OF WORK CARRIED OUT

By NO 78 SQUADRON BREIGHTON.

SECRET

PAGE No. 35/

(*12762-9511) Wt. 22829-1124 70% 8/43 T.S. 700 (*12762-9511) Wt. 42657-3384 150% 1/44 T.S. 780

Notice Control	AIRCRAFT	CREW	DUTY		ME	DETAILS OF SORTIE OR FLIGHT	REFEREN
DATE	Type & Number	CREW		UP	Down		
		T/C Wil com! E (Cont) Bombing	21 29	01 10		
0/4/44	Halifax, 111.	Total Betangon S (New)	***************************************				Ann
	L. V. 905. UR	F/S.Chisholm, J. (Bomb	OTTIGNIES.			The primary target was attacked and bombed at 23 16 hours	Trome
		Sgt. HENderson, J. (W/Op	1			a height of 14,000 feet. Target identified by Red T.I. mar	rers,
		Sgt. White, W. (F/En	(7)			and also Green T.I.s. Bombed on single Red T.I. marker.	
		Sgt.Le-Blanc, T. (R.G.			1102377730000000		
	Can	Sgt. Butler, D. (M. U.					
		Basnater, ' Defree.					
A STATE OF THE PARTY OF THE PAR							
00 11 11 1	77-74-Pare 444	Aus.F/S.Claes, L. (Capt) Bombing	21 27	01 38		
20/4/44	L.V.957.	F/O.Daw, C. (Nav)	f				
	T. A. 321.	Set Gaylor K. (Bomb	OTTIGNIES.			The primary target was attacked and bombed at 23 18 hours,	
		Sgt. Kayes, A. (W/Op	5		10000010000000000000000000000000000000	from a height of 14,000 feet. Target identified by flares	
		Sgt. Harrison, S. (F/Er	10)			and Green T.I.s. Bombed on Red T.I.s. seen to cascade at	
		Bot Drewett. A. (R.G.)			23 27 hours.	
		Sgt. Earle, E. (M. U.	5				Language and the same of the s
	14.497	Perimurals Tri lare					
		t			***************************************		31/15
20/4/44	Halifax. 111.	Can. F/O. Hoffman, W. (Capt	b) Bombing	21 20	01 28		
207.57.55	L.W.520,	Tr/O_Bell. W. (Nav)				The primary target was attacked and bombed at 23 19 hours,	
		F/O Collier R. (Bomb	OTTIGNIES			from a height of 14,300 feet. Target identified by Green	
		Sgt.Barker, J. (W/I)			from a height of 14,300 feet. Parget lightlifet by Gloom warning markers and Red Tyles. Master Bomber ordered second	
		Set. Burns. K. (F/Er	ng)			Southern Red T.I. to be bombed.	
		Sgt.Marley. G. (R.G.	.)			Southern Red T. I. to be bombed.	
	Can	Sgt.Laing, R. (M.U.	;)				
A THE STATE OF THE		extrators.					
30100				21 22	01 20		
20/4/44	Helifex,111,	Sgt. Prince N. (Cap	t) Bombing		0140		
	L.W.511.	Sgt. Waddle, M. (nav.)OPTIGNIES			The primary target was attacked and bombed at 23 20 hours.	
	Can		Chill Tenings			from a height of 11,000 feet. Target identified by red and	
		Sgt. Nicholson, B. (W/OI	?)、			Green m'T's Rombed just to Rast of Red Tales as andicated	
		Sgt.Butler, C. F/E	ng)			by Master Bomber, Red T.I.s. well concentrated. Three good	
		Sgt.Raper, S. (R.G.	: \			fires seen under T.I.s.	
	Carl	Sgt.Duncan, J. (M. U.	• /				
5547					00.10		17.00
20/4/44	Halifax, 111.	Can. W/O. Webber. A. (Cap	t) Bombing	21 25	00 48		
	L.K. 849.	Can Sot Harm son W (Nav)		Town Town	The primary target was attacked and bombed at 23 18 hours,	
		Can. Sgt. Northey, L. (Bonil Sgt. Cameron, D. (W/O)	b) OTTIGNIES.			and a height of 11. 300 feet. Target identified by Red and	1
		Sgt.Cameron, D. (W/O]	p)	100		Green T.I.s. and bombed on same, Landes at SUBBRY on return	33
		Sgt. Yeatman, A. (F/E	ng)			owing to Engine trouble,	-
		Can. Sgt. Fitzgerald, (R.	G.)			CHILD AS STREET,	
	••••••	Can. Sgt.Steeves, R. (M.	U.)				
		·		1			
10000							
The state of the state of							10

PUBLIC RECORD OFFICE		1	2	3	4	5	6
AIR 27/661				1		2	
COPYRIGHT - NOT TO BE REPRODUCED PHOTOGRAPHI	CALLY WITHOU	IT PE	ERMIS	SION		111	11



	AIRCRAFT		The body	Duty	Ti	DME	DETAILS OF SORTIE OR FLIGHT	REFERENCES
DATE	Type & Number	CREW		DUTY	Up	Down	DETAILS OF SORTIE OR FLIGHT	REFERENCES
22/4/44	Halifax, 111,	Sat Wett	T (New)) Bombing	22 57	03 37		
	Dette y 19	F/O. Goddard,	H. (Bomb	DUSSELDORF			The primary target was attacked and bombed at 01 21 hours, from a height of 21,000 feet. Targetidentified by Green an	a
		Sgt. Shaiman, Sgt. Allan,	H. (F/En	g)			Red T.I.s. Bombed on T.I.s. Red surrounded by Greens, Numb	er
4.3		Sgt.Steel, Sgt.Sheerin,	H. (R.G. B. (M.U.				of fires and white smoke seen in target area.	
				6			/ / /	
22/4/44	Halifax, 111,	S/L.Kentish,	J. (Capt) Bombing	22 47	03 44		
		Sgt.Westlrey, F/O.Griffiths,	E. (Nav) L. (Bomb) DUSSELDORF			The primary target was attacked and bombed at 01 21 hours, from a height of 21,000 feet. Target identified by Red and	ß
		Sgt.Wigglesworth	C. (F/En	g)	/ =		Green T.I.s. Bombed Red T.I. cascading. Large fires, very	
De la Pari		Sgt.Welburn, Sgt.Hawkesford,	N. (R.G.	}			concentrated.	
181					201.05			
22/4/44	Halifax, 111.	F/L.Gordon-Davis	P. (Nav)) Bombing	22 48	03 22		
	D.V.910.	Sgt. Laws, F/S. Gillam,	C. (Bomb	DUSSELDORF			The primary target was attacked and bombed at 01 20 hours, from a height of 21,000 feet. Target identified by	
		Sgt.Stark,	K. (W/Op J. (F/En	g)			ENORE by Two Red T.I.s. on the ground, and bombed same, Larg orange fire seen at 01 20 hours, belching black smoke	е
		Sgt.Wanbon, F/S.Delaroy-Hall	C. (R.G. L,G. (M.U.	<u>}</u>			between marshalling yard and river, south of A/P.	-
2/4/44		Can.F/S.Christia Sgt.King,	nson, (Ca	pt) Bombing	22 52	03 32		
	Can.	Sgt. Liston,	J. (Bomb	DUSSELDORF			The primar y target was attacked and bombed at 01 20 hours, from a height of 21,000 feet. Target identified by two Red	
		Sgt. Davidson,	D. (F/En J. (R.G.	g)			T.I. markers, Bombed Two Red T.I. markerson the ground, Large area of fires seen burning from 30 miles after leaving targets.	
		Sgt.Fleet, Sgt.Dareni,	H. (M. U.	}			area	
					00.17	07.16		
2/4/44	Halifax.111.	Aus.F/L.McGregor Can.P/O.Snell,	P. (Nav)		22 43	03 46		
		P/O.Kirner, F/S.Smither,	J. (Bomb	DUSSELDORF			The primary target was attacked and bombed at 01 21 hours, from a height of 19,000 feet. Target identified by Red T.I.	S.
		P/O.Pattison	W. (F/En	g)			Bombed mean centre of three Greens T.I.s. allowing two seconds for overshoot . Large fires seen in target area,	7
		F/O.Palmer, P/O.Stark,	J. (R.G. A. (M.U.				Seconds for overshoot. Large lines seen in target area, Very Concentrated;	
							LANGE LA SORIE SE LEDE	

FORM 541

DETAIL OF WORK CARRIED OUT

By NO 78 SQUADRON, BREIGHTON,

SECRET

PAGE No. 352

(*12762-9511) WL 22899-1124 70x 8143 T.S. 700 (*13799-9511) WL 44067-3384 150x 1144 T.S. 700 FOR THE MONTH OF APRIL 194

DATE	AIRCRAFT Type & Number	Crew	Duty	T	IME		
	TIPE & NUMBER			Up	Down	DETAILS OF SORTIE OR FLIGHT	References,
22/4/44	Halifex,111.	Aus.F/S.Buchanan, F. (F/O.Rayment, D. (I	apt) Bombing	22 54	03 56		

		F/O.Palmer, J. (R. P/O.Stark, A. (M.	.G.)			seconds for overshoot . Large fires seen in target area, - Very Concentrated:	anatt
	Can	P/O.Stark, A.(M	.0.)			very concentrations.	
					100		
		NAME OF TAXABLE PARTY.			0.1		
	distribution of the						
						WARREN WITH THE TAX TO SEE THE TAX T	
			OFFICE	GOM	100	COND ROOM	RAF.
			OPERAT	TONS	S RE	CORD BOOK	FORM 541.
						ARRIED OUT REIGHTON. SECRET PAGE No.	857
	5		Ву	78 SQUA	DRON, B	REIGHTON, SECRET PAGE NO	,
(*12761—9511) (*13799—9511)	Wt 22229—1124 70m 8/43 Wt 44067—3384 250m 1/44	T.S. 700 T.S. 700	FOR THE	MONTH OF	APRIL	19 ¹ / ₁ / ₁	
Dam	AIRCRAFT	CREW	Dury		IME	DETAILS OF SORTIE OR FLIGHT	References.
DATE	Type & Number	ORBW		Up	Down		
22/4/44	Halifax.111.	Aus.F/S.Buchanan, F.	Capt) Bombing	22 54	03 56		
	M.Z.568.	II/O Darment	Nev) Bomb) DUSSKLDORF			The primary target was attacked and bombed at 01 20 hours,	
		Set Rice. J.	W/Op)		·······	from a height of 21,000 fest. Target identified by Red and T.I.s. Bombed single Red cascading T.I. Fires could be seen	reen
		Sgt. Bailey, W.	F/Eng) (R.G.)			OO miles from torget area to to to to to to to to to	
		Sgt McCannoh, J.	M.V.)			30 miles stom catego groups and mid bumben at of 10 nours,	
adath side	L.V. 872, M	nA memorane	ξή) συσταθί				
22/4/44	Halifax.111.	F/L.Broadhurst, J. F/O.Sanders, R.	Capt) Bombing	22 35	23 57		
	ь. v. ооу.	F/S. Jamieson, A.	Bomb) DUSSELDORF			Mission abanded at position 54 14N/01 00 E. Bombs jettisoned	L .
	Gne	Sgt:Phillips, N. Sgt:Larkworthy, G.	W/Op) F/Eng)			safe. Port Outer Engine U/SOil pressure dropped.	
	VII3	Sgt.Evans, L.	R.G.)			These a neighbor 21,000 fact, Carnet identities by an end	
	L.V. 675.	Sgt: Freemantle, J.	M.U.)				
100000		al at a super summer and a super sup	C-t\ Reshina	22 59	03 50		
22/4/44	Halifax, 111.	Set.Kine. L.	Capt) Bombing	22 39	05 50		
		F/S:Pinkerton. 'F.	Bomb) DUSSELDORF			The primary target was attacked and bombed at 01 23 hours, from a height of 21,000 feet. Target identified by Red and 0	reen
		Sgt.Price, G. Sgt.Crompton, J.	W/Op) F/Hpg)			T. T. s. Rembed mean centre of five clusters of Green T. I. s.	
			R.G.) M.U.)			cascading from 01 22 onwards. Northern portion of target are completely covered with incendiary fires as 1/0 left. One la	ge
	1.V.8W.	F/O. Durgenn, E. (74	A),	and star		red explosion.	
22/4/44	Halifax, 111	Can.F/B.Harris, F.	Capt) Bombing	23 04	03 58		
-4 4 4+	L.V.939.	F/S. Woodward, J.	Nav)			The primary target was attacked and bombed at 01 39 hours,	
		F/S, Preede L. W.O. Harvey, W.	Bomb) DUSSELDORF W/Op)	R		from a height of 19.5000 feet. Target identified by Red T.1	
		Sgt. Evans	F/Eng)			s. Ecmbed Red T.I. seen to cascade at 01 37 hours. Large concentration of fires around AP. but others were scattered	QT.460
		Sgt Hamlyn, E. Sgt Oarcy Wood, D.	R.G.) M.Ù.)			Constitution of 11765 around 191, but purpose as on the	
	T.W. 958.	/3. Erom, H. (19	(A)				
22/4/44	Halifax, 111.		Capt) Bombing	22 40	03 48		
	L.V. 795.		Nav) Bomb) DUSSELDORF	•		The primary target was attacked and bombed at 01 25 hours.	
		Sgt. Nicholls, R.	W/Op)			from a height of 20, 500 feet. Target identified by Red T. and tisually Streets Lit up by fires. Bombed single Red T.	•
			F/Eng) R.G.)			on the ground, Attack appeared well concentrated with good	Maria de la companya
			M.U.)			fires in target area.	
		, , , , , , , , , , , , , , , , , , , ,					
The same of							

		1 7			9
AIR 27/661		L	1		2
COPYRIGHT - NOT TO BE REPRODUCED PHOTOGRAPHIC	LLY WITHOUT	PERMIS	SSION	Ш	_



	AIRCRAFT				T	IME	DETAILS OF SORTIE OR FLIGHT	REFERENCE
DATE	TYPE & NUMBER	Crew		DUTY	UP	Down	DETAILS OF SORTIE OR PLIGHT	REFERENCE
2/4/44	Halifax, 111,	P/O.Boswell, J.	(Capt)	Bombing DUSSELDORF	22 37	03 34		
	LeVe 795	Sgt.Crosby, R.	(Bomb)	DUSSELDORF			The primary target was attacked and bombed at 01 19 hours, from a height of 21,000 feet. Target is ntified by by Red	
	1	Sgt. Herring, R.	(T/Cp))			T. T. s. and check on H2S. Bombed one Red T. I. on ground.	
	Cap	t)Sot. McCullough. T.	(R.G.)	•			Large explosion seen in target area about 80/100 miles from target. Leage fires in target area.	
		Sgt.Chittenden, H.	CDL U.J.					
22/14/14	Halifax, 111.	1/0.McCartney, J.	(Capt)	Bombing	22 56	13 41		
-444	L.V.958.	r/S. Brown, N	(Nev)	DUSSELDORF.	-		The primary target was attacked and bombed at 01 19 hours,	
		F/O.Holgate, M. Sgt.Waltham, J.	(Bomb)	DUSSELDORF.			from a height of 21.000 feet. Target identified by Red and	Green
		Sgt; Gibbs; E.	(W/Op))			m T.s. and H2S. Bombed centre of 4 Greens and one Red. Fire	3
Senser II	Can.	\$gt.Bourque, T.	(R.G.)		<u> </u>		around A/P and in throught town, Large explosion seen. ,	
and the second	2.00	Ad somethin						
2/1/14		F/L. Watson, H.	(Capt)	Bombing	22 42	03 20	- 1	
	L.V. 874.	P/O.Burgess, E.	(Bomb)	'DUSSELDORF			The primary target was attacked and bombed at 04 16 hours,	512 m
		P/O:Harrington, R.	(W/O P				from a height of 20,500 feet. Target identified by Red T.I. Bombed Red T.I. seen to cascade at 01 15 hours, Attack seems	
	Con		(R.G.)	2			to be well concentrated . Large explosion at 01 31 hours.	asir .
	Can	Sgt. Hannay, L	(M.U.)					
		all trade						
22/4/44				Bombing	22 38	03 26		
	L.V.873.	F/O.Bell, A. Sgt. Garraway. D.	(Nav)	'DUSSELDORF			The primary target was attacked and bombed at 01 23 hours,	
	AUS	F/S:Sampson, F.	(W/Op)				from a height of 21.000 feet. Target identified by Red and	
		Sgt:Fell, J	(R.G.)	.)	-		Green T.I.s. Rombed on single Red T.I. cascading at 01 21 hours, Fires seemed well concentrated.	
	Can	Sgt. Dyment, L.	(E.U.)				nomes, Fires seems with seems,	
	7.4.00.	3						
22/4/44	Halifax, 111,		(Capt)	Bombing	22 46	03 29		
	L.V. 872. N	Z.F/S.Hendry, W.	(Nav)	DUSSKIDORF			The primary target was attacked and bombed at 6120 hours,	
		F/S:Garget: F.	(W/Op)				from a pright of 20,500 feet. Target identified by Red and Green T.I. s. and visual of band in river. Bombed on single	
		Sgt.Jipp, G.	(F Eng)	1		Red T.I. cascading at 0118 hours, Large concentration of	5002
			(M.U.)				fires in barget areas	
		,		7				
OATE O	ara () () ()	THE WAY THE SHAPE AND THE						
	TANKS HEADER	CHEW	2		100		Carretty is south on fitting	

DETAIL OF WORK CARRIED OUT By No 28 SQUADRON, BREIGHTON.

SECRET

PAGE No. 353

(*12761-9511) WL 2229-1124 70H 8/43 T.S. 700 (*13799-9511) WL 44067-3384 150H 1/44 T.S. 700

DATE	AIRCRAFT	Crew		Duty	T	IME	D	
	Type & Number				UP	Down	DETAILS OF SORTIE OR FLIGHT	REFERENCES.
22/4/44	Halifax, 111.		D. (Cap	t) Bombing,	23 02.	03 54		
	L.V. 868. Can.	P/O. Spence, F/O. McNabney,	J. (Bom	b) DUSSELDORF			The primary target was attacked and bombed at 01 29 hours,	
		Sgt.Parton,	W. (W/O	p)			from a height of 20,100 feet, Target identified by Red and	Green

	AUS. W/O.Joiner, F. (M.U.)		fires in target areas	
	Austri Contract, 174			
S SON W	32530-33		Talkan or some or grown of the	BL arracky
	CADA CADA	The same of		141 2 3 1 2 2

R.A.F. FORM 541

DETAIL OF WORK CARRIED OUT

By No 28 SQUADRON, BREIGHTON.

SECRET

	AIRCRAFT			Dury	T	IME	DETAILS OF SORTIE OR FLIGHT	REFERENCES
DATE	Type & Number	Crew		DUTY	UP	Down	DETAILS OF SORTE OR PERMIT	
22/4/44	Halifax, 111.	F/L.Davies,	D. (Capt) Bombing,	23 02.	03 54	*	
	L.V.868. Can.	P/O. Spence, F/O. McNabney,	J. (Bomb) DUSSELDORF			The primary target was attacked and bombed at 01 29 hours, from a height of 20,100 feet. Target identified by Red and	Green
•		Sgt.Parton, Sgt.Cadman,	W. (W/Op A. (F/En)				
		Sgt.Lillico.	G. (R.G.	Š			cascade at 01 28 hours, Concentrated fires with large smooth	
		Sgt. Firth,	J. (M. U.	\$			pall up to 10,000 feet.	
	EXAMPL 0	The Add to		I F)				
270744	Halifax, 111.	F/S. Wilson,	D. (Capt) Bombing	22 44	03 24		
	TV-905- I	Z.F/S.Hallam.	H. (2nd S. (Nav)	Pilot)			The primary target was attacked and bombed at 01 19 hours,	
	Car	F/S.Chisholm,	S. (Nav)) DUSSELDORF			Target Identified by Red	
		Set Henderson.	J. WOD	5			m T - and troe Bombed on one Red T. L. Cascacing at VIII IIV	rs,
		Sgt. White,	j. W/Op W. F/Eh	g) .		*	Attack spread out around A/F. Some good fires seen.	
	Car	Sgt. Butler,	D. (M.U.	}	ļ,,,,,,,,,			
-01³31³113		Sgr. Bucter,	D. In. 0.					
00/1/11	17-14-0-444	AUS.F/S.Claes,	T. (Cant) Bombing	23 00	01 32		
22/4/44	L.V. 957.	P/02Daw.	C. (Nav)	i			to the Ward and too being token did.	
		Sgt.Gaylor,	K. (Bomb) DUSSELDORF			Target was not reached owing to Navigator being taken ill, Furthest point reached was 51 50N/02 23E also H2S. U/S.	
		Sgt.Hayes, Sgt.Harrison,	A. (W/Op S. (F/En)			All bombs jettisoned safe.	
		Sgt.Drewett,	A. (R.G.	5				
SP 00 11 1		Sgt. Earl,	E.CH.U.					
22/4/44	Halifax, 111.	Can.F/O.Hoffman,	W. (Cant) Bombing	22 51	03 52		
-444	L.W.520.	F/G.Bell,	W. (Way)	***************************************			The primary target was attacked and bombed at 01 24 hours,	
		F/O.Collier,	R. (Bomb	DUSSELDORF			Tawar Tawar Ted by keu anu	
		Sgt.Banker,	J. (W/Op K. F/En	9)			m T - Demhad on several Greens as Red T. L.S. Seen Ju	st
		Sgt. Marley,	G. (R.G.				the prior to bombing went out. Fires seen merging into	
	Cen	Sgt.Laing,	R. M.U.)			one really large concentration.	
								············
22/4/44	Halifax.111.		M. (apt) Bombing	22 50	01- 00	TO 10 36 1 200 *	
	L.W.511.	Sgt.Waddell,	M. (Hav)) Dudder Doba			The primary target was attacked and bombed at 01 29 hours,	
	Can.	F/O.Nelson, Sgt.Nicholson,	B. (W/Op	DUSSELDORF			from a beight of 20, 000 feet. Target identified by fires	•
		Sat.Butler.	C. FEn	g)			and Red and Green T.I.s. Rombed position of three cascading	g
	· · Can	Sgt.Dumcan,	J. (R.G.)			Red. Good fires spread over whole of target area.	
Wat VIV	Thomas are	Sgt.Raper,	S. (M. U.	1				
								57

PUBLIC RECORD OFFICE	1	2	3	4	5	1
Reference:					_	
AIR 27/661			1	E (200	2	

	PUBLIC RECORD OFFICE	1	2	3	4	5	6
Reference:-		1 1	- 1	- 1		- 1	
AIR 27/66	1			1		2	1 1
COPYRIGHT - NOT TO RE	REPRODUCED PHOTOGRAPHICALLY	WITHOUT P	211403	SION			1

	AIRCRAFT	CREW		DUTY	T	IME	DETAILS OF SORTIE OR FLIGHT	REFERENCE
DATE	Type & Number	- CABW			UP	Down		
14/44	Halifax, 111.	Rob West lev	J. (Capt)	Bombing	21 42	04 14		
	241.0191	F/O.Griffiths.	L. (Bomb)	KARLSRUHE			The primary target was attacked and bombed at 00 54 hours, from a height of 19,200 feet. Target identified by Red T.T.	(2
		Sgt.Wigglesworth,	K. (F/Eng)			and Red flares with vellow stars, Bombed centre of Red T I.	
			N. (R.G.)	4		·······	s, markers on ground, Area of target area burning well. Rathe	r
A./A.,192			B. (M.U.)	SOMETHING .			scattered fires.	
2/4/44	Halifax, 111,	133029.F/O.Speller	.F. (Capt) Bombing	21 43		NE TENTA THIS CONQUESTATOR	
44 44	L.W.515.	136955 F/O. Kadwell	H. (Nev)				the price to benching word out, Fixon seen merging into	
4		112765.F/L. Dalrymp	Le, (Bomb) KARLSRUHE			Carcon 1.1. a. MISZING* In Several arreers as red ",1, a. seon jo tax nature to a salar went out, Fixes seen merging into one really large concentration.	3.0
		1602187, Sgb, Nichol 1810699 Sgt, Haywoo	Is,R(W/O	p)			true a height of 20,500 fact, Carget !dentified by led and	
		1593771 Sgt.Line,	A. P.G.)				
4.0	L. H. 520.	951791.F/S.Creen,	C. (M. U.	<u></u>				
4/4/4	Halifax, 111.	F/S.Richards,	D. (Capt)	Bombing	21 39	04-11		
		Sgt. Barbour,	D. (Bomb)	KARLSRUHE			The primary target was attacked and bombed at 00 43 hours,	
		Sgt. Pilkinton,	W. (W/Op) C. (F/Eng				from a height of 17,800 feet. Target identified by Red and	
		Sgt. Bennetzt,	C. (F/Eng)			Green T.I. markers. Bambed salvoe of Red and Green T.I.s.	
	T.V.957.	Bgt Mackrie,	G. (R.G.)				on ground, Scattered incend, fires and large explosion in target area at 00 45 hours.	
23/4//14	79-11 Gr 144	Sgt. Jones,	Gr. (Trans.)	1000			darger area as or 4) indias	
24/4/44	Halifax, 111.	Can.F/S.Christians	on, (Capt) Bombing	21 58	04 08		
	M.Z.557.	Sgt King, P Sgt Liston J	(Nav)	KARLSRUHE.			The primary target was attacked and bombed at 00 47 hours.	
	Can	F/S. Hale, A	(W/Op)	KARLSRUHE			from a height of 17,500 feet. Target identified by Red with	
		Set Davidson, D	. (F/Rng)				Vellow stars, and hombed on same Small fires meen in targe	t
	Can	Sgt.Fleet. J	. (R.G.)	DUSSEDOTE			area, a lot at or 21, 000 reat, farget Lientified by ned	
	1.4609.Val	Sgt.Darani, H	(M.U.)	(T/4)				
24/4/44	Halifax, 111,	us.F/L.MoGregor, E	. (Capt)	Bombing	21 37	04 21		
	L.V. 788. C	an.P/O.Bentson, M	(2nd Pl	t)			- leff to to 10,000 feet.	
		P/O.Kirner. J	(Bonib) I	KARLSRUHE			The primary target was attacked and bombed at 00 47 hours, from a hoight of 48,000 feet. Target identified by Red and	
		P/O.Pattison, W	(F/Eng)				Green flares and Red with yellow stars, Bombed concentration of Reds and one Green in Bomby sight, Good concentration of	(Seet)
	2.1.000	F/O.Palmer, J	(M.U.)				fires seen in target area after bombing.	
	445							
TOVES	Figure to planter	TOTAL STREET			1 11	Direct	manage or creation in the second second	

Ropy 541

DETAIL OF WORK CARRIED OUT

By No. 78 SQUADRON. EREIGHTON.

SECRET

PAGE No. 354

(*12761-9511) Wt 20009-1124 70M 8/43 T.S. 700 (*13799-9511) Wt 44067-3384 150M 1/44 T.S. 700

FOR THE MONTH OF APRIL. 19 44.

DATE	AIRCRAFT	CREW	DUTY	TIME		DETAILS OF SORTIE OR FLIGHT	References.
DAIL	Type & Number	CREW	Dorr	UP	Down	DETAILS OF SORTIE OR FLIGHT	REPERENCES.
24/4/44	Halifax, 111.	Aus.F/S.Buchanan,F. (C	apt) Bombing	21 47	04 25	Note to their sections.	
	M.Z.568.	F/O.Rayment, F.(N F/S:McKenzie, A.(B	omb) KARLSRUHE.			The primary target was attacked and bombed at 00.45 hours,	***************************************
	7/18	Sgt:Rice, 'J.(W	/Op)			from a height of 19,500 feet. Target identified by Tellow	

	Can.P	Pattison, W. (F/R) Vo. Stark, A. (R. C) Palmer, J. (M. U	•)		Green flares and Red with yellow stars. Bombed concentr of Reds and one Green in Bomb/sight, Good concentration fires seen in target area after bombing.	ation of
22/14/14						TOWNERGE
DV-5	Date of the same	The Charter	Total	E MOSTE OF STREET		
				o W. Seronasi		

FORM 5

DETAIL OF WORK CARRIED OUT

By No. 78 SQUADRON. BREIGHTON.

SECRET

PAGE No. 354

(*13761-9511) Wt. 22229-1124 70H 8/43 T.S. 700 (*13799-9511) Wt. 44067-3384 150M 1/44 T.S. 700 FOR THE MONTH OF APRIL. 19 44.

DATE	AIRCRAFT	CREW	Duty		Гіме	DETAILS OF SORTIE OR FLIGHT	REFERENC
DATE	Type & Number	CREW	Doll	Up	Down	DETAILS OF SOUTH ON THOSE	
		Aus.F/S. Buchanan,F. (Car	at) Rombine	21 47	04. 25	Por region security at	
4/4/44	Halifax, 111.	F/O.Rayment, F. (Nav	be) Domoring	21 41			
	M.Z.568.	F/S:McKenzie, A. (Bor	mb) KARLSRUHE.			The primary target was attacked and bombed at 00.45 hours,	
•••••		Sgt.Rice, J. (W/C	000			from a height of 19,500 feet. Target identified by Tellow	
		Sgt.Bailey, W. (F/F	ang)			markers and Red T.I.s. Bombed mean centre of scattered Red	ľ
		Sot Harmer. J. (R. C	3.)			T.I.s. Fires seemed scattered in target area.	
12 V VII	20378444	Sgt. McCannon, J. (H. U	J.)		·		
				04.50	01.46		
24/4/44	Halifax,111.	Aus.F/S.Claes, L. (Car F/O.Daw. C. (Nav	Dt Bombing	21 52	04. 16		
2.6	L.K. 840.		nb) KARLSRUHE	200.53	in the	The primary target was attacked and bombed at 00 39 hours,	
		F/L.Kelt. J. (Box Sgt.Hayes, A. (W/C	m)			from a height of 20, 000 feet. Target identified by Red and	••••••
		Sgt. Harrison, S. (F/I	Eng)			Green T.I.s. Bombed glow on cloud of Red T.I.s. Huge yellow	
		Sgt.Hayes, A. (W/C Sgt.Harrison, S. (F/I Sgt.Drewett, A. (R.C	3.5			explosion seen at 00 40 hours, and many fires.	
		Sgt Earl, E. (M.	J.)				
4 4 4 4			THE RESERVE OF THE PERSON NAMED IN	* * * * *	1000		
01 /1 /1 1	Halifax.111.		pt) Bombing	21 50	01 21		
24/4/44	Halifax.111.	F/S.King, D. (Nav	bo) pompring	21 70	0, 2,		
E5/9215	1.V.919.	F/S. Pinkerton. F. (Box	mb) KARLSRUHE			This Aircraft returned early owing to excessive vibration	
	,	Sgt.Price, G. (W/C	000			in tail unit, Furthest point reached 49 50N/01 40 E.	
		Sgt.Price, G. W/C Sgt.Crompton, J. (F/I	Eng)			Bombs Jettisoned safe in sea.	
MILE TO STATE OF THE STATE OF		Sgt.Brackley, A. (R.	3.)				
		Sgt.Raynes, F. (1.1	u.)				
	10.704 690	USA SIGNAL AND					
24/4/44	Halifax, 111.	Can.F/L.Harris, F. (Car	pt) Bombing	21 47	03 57		
	L.V.939.	F/S. Woodward, J. (Nat	mb) KARLSRUHE			The primary target was attacked and bombed at 00 44 hours,	
	Can,	F/S.Preece, L. (Box	mb) KARLSRUHE			from a height of 17,500 feet. arget identified by Illuminat	
		W/O.Harvey, W. (W/O	Op)		-	ing flares and Green and Red T.I.s. River also clearly seen.	70.5
		Sgt Evans, K. (F/1 Sgt Hamlyn, E. (R. (ang)			Rombed on cluster of Red T.T.s. cascading at 00 43 hours.	
						Large concentration of fires seen in South part of target ap	98
	PA Water	Sgt. Garey Wood, D. (11.1					
24/4/44	Halifax. 111.			21 30	04 35		
		P/O. Corley, W. (Ner	ν)				
CER INC.		F/O.Officer, H. (Box	mb) KARLSRUHE			The primary target was attacked and bombed at 00 43 hours, from a height of 18,500 feet. Target identified by Red and	
		Sgt.Wright, C. (W/C	00)			Green T.I.s. Bombed cluster of Red and Green T.I.s. Many fir	98
		Sgt. Hawthorne, R. (F/I				in target area but some scattered.	
The second		F/S.DelaroyHall.G.(M.)				THE PATRICE STEE DAY SAME SOURSELESS	
		rys Delaroy - Tall of (114)	8.8.2				
2 57.8	DAMES AND STREET		HE MEX	12.55			
THE RESERVE OF THE PARTY OF THE	CRISI DE LA CONTRACTOR						J.

PUBLIC RECORD OFFICE	1	2	3	4	5	6
AID 07/661			\perp		Ц,	_
AIR 27/661	1		1	v I v	2	



DATE	AIRCRAFT	CREW		Duty	T	IME	DETAILS OF SORTIE OR FLIGHT	REFERENCES
DATE	Type & Number	CREW		Dorr	UP	Down	DETAILS OF SURITE OR PLICAT	REPERENCES
24/4/44	Halifax, 111.	F/L.Gordon-Davis,J.(apt)	Bombing	21 41	04 31		,
	20.01550	Sgt.Laws, C.	Bomb)	KARLSRUHE.		-	The primary target was attacked and bombed at 00 43 hours,	
		F/S.Gillam, K.	/Op)	`			from a height of 18,500 feet. Target 1 dentiffed by Red and Green T.I. and Red with yellow flares. Bombed concentration	
			Eng	2			of four greens, Good concentration of fires but at time of	
		Sgt.Charles, E.	L.U.)				bombing seemed scattered.	
		100000	- 1					
24/4/44	Halifax, 111.	P/O.Boswell. J.(Capt)	Bombing	21 32	04 44		
-4 4	L.V.901.	r/S.Steel, C.(Nav)	MARLSRUFE				•••••••••
		Sgt.Crosby, H. (Bomb)	KARLSRUHE			The primary target was attacked and bombed at 00 45 hours, from a height of 19,000 feet. Target identified by P.F.F.	
		Sgt. Herring, R. (V/Op))		E CANSAN A PARENT	Red with Green T.I.s. also wanganui and H2S.check. Bombed	
		Sgt.McCullough, T. (1	2.G.)	•			single wanganui Red with yellow stars, Large fires seen	7
			1.U.)				burning in area covered by T.I. s. Several scattered fires	
	Paralle						with one large concentration.	
24/4/44	Halifax, 111.	31398.F/O.McCartney,J.	(Cap	t) Bombing	21 45			
	L.V.958.	1457210.F/S.Brown. N.	(Nav					
		151997. F/O. Holgate.M. 1021045.Sgt, Waltham, J.	LBom	KARLSRUHE			MISSING.	•••••
		1819251.Sgt.Gibbs,H.	III/E	ng)				***************************************
	Can.	204527. Sgt. Bourque, T.	(R.G.	.)			27 8772 中国 3 1887 1887 1887 1887 1897 18 3 3 4 4 4 4 3 4 5	
		1796390.Sgt.Skeat, J.	(M.U	.)				
	CANAL							
24/4/44	Halifax, 111,	F/L. Watson, J.	Capt	Bombing	21 34	03 50		
4.00	L.V. 874. Can	P/O.Winn, F.	2nd 1	Plt)				
		P/O.Burgess, E. P/O.McKenzie, T.	Nav.)	KARLSRUHE			The primary target was attacked and bombed at 00 41 hours,	
		P/O. Harrington, R.	W/Op	- RACIAGROIDS			from a height of 19,000 feet, Target identified by Red and	
		F/O.Clayton, D.	F/En	g)			Green T.I.s. and Red with yellow stars, Three Red T.I.s. in	
	Can		R.G.				bomb/sight, Many fires starting in large area, Huge Red	
		Sgt, Hannay, L.	M.U.				explosion in target area at 00 53 hours.	
24/4/44	Halifax, 111	F/S. Wilkinson, J.	Capt	Bombing	21 35	03 59		
	D.V.875.	F/O.Bell, A.	Nav)					
				KARLSRUHE			The primary target was attacked and bombed at 00 46 hours.	
	Aus	F/S: Sampson, F. (W/Op) F/Eng	,			from a height of 17,000 feet. Target identified by Red and Green T.I.s. also visually. Bombed three Red T.I. markers.	
	· · · Can	Sgt.Dyment, L.	R.G.				on ground, Incendiary fires around T.I.s, which later be-	
and the same	**********		M.U.				came rather scattered.	
				DIST	400		THERETO I ON DOLLIE OF STREET, OF THE STREET,	

DETAIL OF WORK CARRIED OUT

By No 78 SQUADRON, BREIGHTON.

SECRET

PAGE No. 355

(*13762-9511) Wt. 22229-1124 70M 8/43 T.S. 700 (*13799-9511) Wt. 44067-3384 150M 1/44 T.S. 700

FOR THE MONTH OF APRIL 1944

LIGHT	Dansen
DETAILS OF SORTIE OR FLIGHT	REFERENCES.
bombed at 00 51 hours	
1000	bombed at 00 51 hours

Aus	Sgt. Garraway. F/S. Sampson, Sgt. Fell.	D. (Bomb) F. (W/Op) J. (F/Eng	KARLSRUHE	The primery target was attacked and bombed at 00 46 hours, from a height of 17,000 feet. Target identified by Red and Green J.I.s., also visually . Rombed three Red T.I. markers,	
 · · · Can	Sgt.Dyment,	L. (R.G.) J. (M.U.)	amin's man	 on ground, Incendiary fires around T.I.s, which later be-	
9.84 9 3 0 0 0 0 0 0 0 0 0 0 0 0 0 0 0 0 0 0	TOTAL TOTAL			Incidence Sourier of League 1	gassinger

APPENDIX //

R.A.F. FORM 541

DETAIL OF WORK CARRIED OUT

By No 78 SQUADRON, BREIGHTON,

EA 120 OF STUDENT' ENTERING"

SECRET

PAGE No. 355

(*12761-9511) Wt. 2229-1124 70M 8/43 T.S. 700 (*13799-9511) Wt. 44007-3384 150M 1/44 T.S. 700

DATE	AIRCRAFT	CREW		DUTY	1	IME	DETAILS OF SORTIE OR FLIGHT	REFERENCE
DAIL	Type & Number	CASH		D011	UP	Down	DETAILS OF SORTIE OR PENGET	KEPERENCE
24/4/44	Halifax.111.	F/L.Downs, F/S.Prichard,	B. (Capt)	Bombing	21 40	03 30		
		F/S. Hendry	D. (2rd P1 W. (Nav)				The primary target was attacked and bombed at 00 51 hours ,	
••••••	A	F/S. Sherwin,	A. (Bomb)	KARLSRUHE		1	from a height of 18,000 feet. Target identified by Red and Green T.I. Bombed on centre of cluster of Red T.I.s. Fairly	G
	ļ	F/S. Cargett	F. (W/Op)				scattered attack.	
	Arre	Sgt.Jupp.	F. (F/Eng)	water			scarce of a course of the same	
	Au	W/O.Joiner,	F. (M.U.)				The commence of the control of the c	
\$\$\#\\$15	British 164, c				-	65.54		
/4/44	Halifax.111.	F/S.G111,	R. (Capt)	Bombing	21 57	04 28		
	L.V. 876.	F/S.Flint,	G. (Nav)					
	Car	F/S. Saunders,	J. (Bomb)	KARLSRUHE			The primary target was attacked and bombed at 00 47 hours, from a height of 19,400 feet. Target identified by Red T.I.s	
		Sgt. Eakin, Sgt. Woodrow.	T. (W/Op) P. (F/Eng)				Bombed Red T.I. seen to cascade at 00 45 hours. Fires seemed	
	· · · · · · · · · · · · · · · · · · ·	Sgt.Miller.	F. (R.G.)				fairly concentrated.	······
20.12.44		Sgt Duncan,	C. (M.U.)					
24/4/44	Halifax,111	F/L.Davies,	D. (Capt)	Bombing	21 53	04 38		
	L.V. 868.	P/O.Spencer	V. (Nav)					
		F/O.MoNabney.	J. (Bomb)	KAPLSRUHE			The primary target was attacked and bombed at 00.51 hours,	
		W/C.Markland, Sgt.Cadman,	A. (W/Op) A. (F/Eng)				from a height of 18,000 feet, Target identified by Red and Green T.I.s. Bombed centre of five RedT.I.s. cascading at	
		Sgt.Lillico,	G. (R.G.)				00 49 hours. Fires were concentrated.	••••••
		Sgt.Firth,	J. (M.U.)					
24/4/44	Halifax, 111,	Sgt:Prince.	M. (Capt)	Bombing	21 55	04 06		
	L.K. 838.	Sgt.Waddell;	M. (Nav)					
	Can	F/O.Nelson,	L. (Bomb)	KARLSRUHE			The primary target was attacked and bombed at 00.47 hours, from a height of 18,000 feet. Target identified by Red T.I.s.	
		Sgt. Nicholson,	B. (W/Op)				Bombed on Red T.I. markerson ground. Target area seemed well	
	· · · · · Con	Sgt.Butler, Sgt.Duncan,	J. (R.G.)				alight with fires:	
319444	Can	Sgt.Raper,	S. (M.U.)	•••••••				
24/4/44	Halifax.111.	F/L. Broadhurst,	J. (Capt)	Bombing.	22 04	04. 19		
	L.V.957.	F/O.Sanders,	R. (Nav)					
		F/S. Tamieson,	S. (Bomb)	KARLSRUHE			The primary target was attacked and bombed at 00 43 hours,	
		Sgt.Phillips,	N. (W/Op)				from a height of 19,000 feet. Target identified by Red T.I.s. and Red with yellow stars. Bombed centre of Red T.I.s. Many	
		Sgt. Evans.	L. (R.G.)				good fires with some scattered to South.	
		Sgt.Freemantle,						
PC 33 547.5	M414 #45 4145			- Sarbita.				
- Dise				- State				ಲಾ
The second secon								





NOW T			771.50		and the second	Tı	ME	DETAILS OF SORTIE OR FLIGHT	REFERENCE
DATE	AIRCRAFT Type & Number	Crew			DUTY	UP	Down		
/4/44	Haligar, 111.	dan.F/O.Hoffman,	₩. (° ₩. (i	apt)	Bombing,	21 54	04 40	The primary target was attacked and bombed at 00 49 hours, from a height of 19,300 feet. Target identified by Red T.I.	,
4444	L.W 520.	F/O.Bell, F/O.Collier,	R. (B	omb)	KARLSRUHE				·····
	-	Sgt. Barker,	J. (W	/Op)	·····			fire spreading from ce ntre of target area.	
		Sgt.Burn,	G. H	Eng)	/				
	Ça	Sgt.Laing,	R. 1	.U.)					
			- 10		Bombing	21 41	03 35		
24/4/44	Halifax, 111.	F/S.Wilson, m.F/O.Peterson,		av)				The primary target was attacked and bombed at 00 44 hours,	
	L.V.905. Ca	F/S.Chisholm,	J. (1	(dmo	KARLSRUHE			The primary target was attacked and beneficed by Red and from a height of 19,000 feeb, Target identified by Red and green T.I.s. Bombed centre of clister of Red T.I.s. Scatter green T.I.s. Bombed centre of clister of Red T.I.s. Scatter	ed.
		F/L.Fudge,	T. (/Op) Eng)			green T.I.s. Bombed centre of Claster of River around a/r. One large fire near railway works.	
		Sgt. Whites Sgt. Butler,	D. (1	2.G.)				fires around at. one 2-0	
	- Car	Sgt LeBland,	T. (1	(.U.)					
	444	Can.F/O.Bentson,	N. (capt)	Bombing	21 48	03 31		
26/4/44	Halifax, 111.	Can.Sgt. Higgins,		UST T	***************************************			The primary target was attacked and bombed at 00 49 hours,	
	2000	F/O.Erricker.	W.	Bomb W/Op	VILLENEUVI St Georges			The primary target was attacked and tolked by Tellow from a height of 12,000 feet. Target identified by Tellow T.I.s. Bombed on Yellow T.I.s. in fires, Fires were well:	
		Sgt. Buchanan,	R.	F/Eng	7)			concentrated.	
	62.7.885. T	Bgt.Scott.	J. (R.G.)			001001102	
	1 0a	. Sgt. Gilohrist,	Kr. f	are Us					
	Halifax, 111,	F/L.Gordon-Davis	, J.(Capt) Bombing.	21 45	02 54	* 00 10 home	
26/4/44	L.V. 815. Ca	n.F/O.Sait.	14.	IVEVI) VILLENBUV	R.		The primary target was attacked and bombed at 00 42 hours, from a height of 11,000 feet, Target identified by Red T.L.	Se
		F/S.Gillam,	K.	W/Op	ST GEORGES	•		from a height of 11,000 feet, larger than Explosion seen in	
		Set Starky	J.	(F/En	g)			A/P at 00 53 hours, Fires very well concentrated.	
	T. Y. 170.	Sgt. Wanbon', Sgt. Charles,		R.G.			-		
					No.	22 05	03 31		
26/4/44		Can.F/S.Christians	100 at 15 m	/hr1) Bombing		0))!	the steed and howbed at 00 53 hours	3
	1.2.557	Sgt King, m.Sgt Liston,	T.	(Bomb) VILLENBUV	E			-
	CE			(F/Er	ST-GEORGE	8		fires. Series of explosions seen in target area.	
	, , , , , , , , , , , , , , , , , , ,	Sgt.Davidson, in Sgt.Fleet,		R.E.				10 mm 1 m	15
	- Gi	Sgt.Darani.		(M. U.					
	4 -2016 8383				<u> </u>				
SPARATE	1 1 1 1 1 1 1 1 1 1 1 1 1 1 1 1 1 1 1	a la comme	25.1						100000
***************************************	The Property					THE STATE OF	The state of	British of North in Flagur	1

FORM 541.

DETAIL OF WORK CARRIED OUT

By No 78 SQUADRON, BREIGHTON.

SECRET

PAGE No. 356

(*13799-9511) Wt. 44067-3384 150M 1/44 T.S. 700

FOR THE MONTH OF APRIL 19 14

	11) Wt. 44007—3384 130M 1/44				T	IME	DETAILS OF SORTIE OR FLIGHT	References.
DATE	AIRCRAFT Type & Number	Crew		Duty	UP	Down		
26/4/44	Halifax, 111. Aus.	/L.McGregor,	E. (Capt)	Bombing	21 56	03 05		
	L.V. 788. Can.	/O.Snell, /O.Kirner,	J. (Bomb)	VILLENBUVE			The primary target was attacked and bombed at 00 45 hours.	

		Sgt.Darani, H.(M.U.)				
		* * * *	(1875) (1)	37 20	65 40		
24 75 55 1				- 176	(40)42	Application of the second of the second	(SEE STATE OF THE PARTY OF THE
	AGCMT.	CPW CPW	F F 100-		111		

He Ho Th. Districture, Performer.

OPERATIONS RECORD BOOK

APPENDIX

R.A.F. FORM 541

DETAIL OF WORK CARRIED OUT

By No 78 SQUADRON, BREIGHTON.

SECRET

DATE	AIRCRAFT	Crew			DUTY		Гіме	DETAILS OF SORTIE OR FLIGHT	REFEREN
2	Type & Number		11.18			Up	Down	DEFINITION OF CONTROL ON A PARCEL	TOT DALBA
26/4/44	Halifax, 111. Aus	F/L.McGregor,	E. (Capt)	Bombing	21 56	03 05		
	082	P/O.Kirner,	J. (Bomb)	VILLENBUVE			The primary target was attacked and bombed at 00 45 hours.	100
	-	F/S.Smither,	W. (W/Op)	ST. GLORGES			from a height of 9,000 feet. Target identified by Red W. T.	
		P/O.Pattison,	W. ()	F/Eng	3)			and bombed on Cluster of Red T.I.s. Fires seen burning	
		P/O.Stark,		R.G.				in target area.	
SPACATY	263520-114200	F/O.Palmer.		MaUa)		10072	-		
26/4/44	Halifax, 111, Aus	V/O. Buchanan.	S- (c	(tree	Bombing	22 02	03 25		
		F/C.Rayment,	F. (1	Nav)			65 65		
		F/S.McKenzie.	A. (1	Bomb)	VILLENBUVE			The primary target was attacked and bombed at 00 48 hours.	
		Sgt.Rice,	J. (1	(Op)	VILLENEUVE Sg.GEORGES.			from a height of 10,000 feet, Bombed centre of a cluster	
		Sgt.Bailey,	W. (I	Eng)			of Yellow T.I.s. Large explosion seen in target area at	
		Sgt. Harmer,		.G.)				01 10 hours, Three fires seen to East of Target in built up	
SECTION .	10027100 144 C	Sgt McCannon,	J,. (1	lelle)	10000000	84,82	100	area	
26/4/44	Halifax. 111Can.	F/O.Hoffman.	W. (c	apt)	Bombing	21 58	03 39		•····
		F/0.Bell;	W. (1				-5 55		
		F/O.Collier,	R. (I	domb)	VILLENEUVE			The primary target was attacked and bombed at 00 45 hours,	
		Sgt.Barker,	J. (W	(40)	ST GEORGES			from a height of 11,700 feet. Bombed on Red T.T.s on ground	
		Sgt. Burns.	K. F	Eng	λ			Scattered fires, Bombs seen falling and stick burning on	
		Sgt.Marley, Sgt.Laing,	Go (R	.G.)				railroad, and a product of the control of the contr	
		ogrenarite	·						
26/4/44	Halifax, 111,	F/S.Carter.	A 10	an+1	Bombing	21 53	03 23		
-7 -7		F/S.King.	D. (N		DOMOTIE	21 55	05 25		
		F/S. Pinkerton.	F. (B	omb)	VILLENEUVE			The primary target was attacked and bombed at 00 44 hours.	
•••••		Sgt.Price,	G. (W	(a0)	ST GEORGES			from a height of 12,000 feet. Bombed cluster of Red m T	
		Sgt.Crompton,	J. (F	/Eng)			markers, on the ground One Marge explosion seen in target	
		Sgt.Brackley,	A. CR	.G.)				area. Deplie of the fact of the second of th	
		Sgt.Raynes,	F. (M	·U.)					••••••
100 CO 100 CO									
26/4/44	Halifex. 111Can.				Bombing	21 50	02 59		
	L.V.939.	P/S. Woodward,	J. (N						
		F/S.Preece,	Le.(B	amla)	VILLENEUVE			The primary target was attacked and bombed at 00 45 hours,	
		W/O.Harvey,	H. (W	(PO)	ST GEORGES.			from a height of 10, 000 feet, Bombed on Red spot fires	
		Sgt. Hamlyn,	E. (R			***************************************	***************************************	and clouds of smoke was seen coming from target area.	
		Sgt. Carey-Wood,	DetM	11.				* ***	
	Lancas and the	3 17 22 3 13004	20, 120						
8/1/11/1°	1071142-11				345145	184 10	TEL IV		1

		The second second							
STORY OF									50

PUBLIC RECORD OFFICE	1	2	3	4	5	6
AIR 27/661			\dashv		4	_
AIR 277001	In	111	1	ri li	2	1.1

<u>P</u>	JBLIC RECORD OFFICE	1	2	3	4	5	6
Reference:-						- 1	1
AIR 27/661		111	Lu	1	uli	2	111
COPYRIGHT - NOT TO BE REP	RODUCED PHOTOGRAPHICALLY WI	THOUT	PERMIS	SION			-

Total No.	AIRCRAFT	CREW		DUTY		IME	Details of Sortie or Flight	REFERENCE
DATE	Type & Number	CREW		2011	Up	Down		
26/4/44	Halifax, 111.	5/0 0 ml or W (1	Thur)	Bombing	21 40	03 11		
	Lie Ve-4-7-Ue	F/O Officer. H. (I	Bomb) V3	LLENEUVE			The primary target was attacked and bombed at 00 45 hours, from a height of 9,500 feet. Target identified by Red T.T.s	,
		P/L Fudgey Pv(T	F/Eng)	GEORGES			Bombed on two Red T.I.s. P.F.F. were not accurate again.	
			(G.)					
	Can	F/S. Bongard, K. (1	u.U.)					
	9*2*275	No speciment of the	107	Text bit in the				
26/4/44	Halifax, 111,	B 1 10 10 10 10 10 10 10 10 10 10 10 10 1	Capt) I	Bombing	21 57	03 26		
	L.K. 748.	P/O. McKenzie. T. (I	Bomb) T	VILLENEUVE			The primary target was attacked and bombed at 00 47 hours,	
		P/O. Harrington, R. (V	#/Op) 15	ST GEORGES		ł	from a height of 9,000 feet, Bombed on two Red spot MACK fires, and railway lines. Concentrated bombing of target	
			F/Eng)				area.	
	Can	P/O.Woodward, A. (I Sgt. Hannay, L. (I	R.G.)					
	5 13° A° 34 1°	permanay, , mer				, ,		
26/4/44	Halifax, 111.		Capt) I	Bombing	21 44	03 07		
	-p. v. 1998 - Aus	P/O Barrael ough. E. (Nav)	Name and Park Street			The primary target was attacked and bombed at00 44 hours,	
		F/L. Parsons. J.	Bomb) \	ATTIEMENAE	***************************************		from a height of 11,600 feet. Target identified by Red T.I. Bombed to East of spot fires wheere most bombs were falling	8.
			WOP)	ST GEORGES			Bridge over river on West of South of target seen blown up.	
			R.G.				77-5	
	Serie odes	F/S.Delaroy-Hall]G.(1						
SEVENIE								
	Halifax, 111.	P/O.Boswell, J.Co	Capt)	Bombing	21 42	03 21		
	-L.V.901.	F/S.Steel, S.() F/S.Crosby, H.()	Nav) Bomb)	VILLENEUVE			The primary target was attacked and bombed at 00 45 hours,	
		Set Herring. R. (W/Op)	ST GEORGES .			from a height of 11.600 feet. Bombed slightly beyond T.I.s.	
		Bgt. Holocmbe, J. ()	F/Eng)				Two fires seen appeared to be extreme South and centre of marshallin g yards.	
	Can		R.G.				of marshariting yards,	
88\M\61	000 H294 344 9							
26/4/44	Halifax, 111Gan	.F/S.McLear, M.(Capt)	Bombing	22 01	03 33		
	M.2.577.	IT. Evans, C.(Nav)	VELLENEUVE			The primary target was attacked and bombed at 00 50 hours	
	Can	F/S.Connor, R.	W/Op)	St GEORGES			from a height of 11, 400 feet, Bombed cluster of Yellow T.I	•
		Sgt. Moss, K. (F/Eng)				markers on the ground. Few well concentrated fires seen	
	Can	.W/O.Woods, E.	R G.				going in target area.	
5/3/34	267 422 444 44	T/S, Angus, J.	M.U.)					
	E 1 () 1 E 1 () 1 () 1							Liveha

DETAIL OF WORK CARRIED OUT

By no 78 SQUADRON, AFRIE BREIGHTON.

SECRET


(*12761-9511) Wt. 2229-1124 70M 8/43 T.S. 700 (*13799-9511) Wt. 44067-3384 150M 1/44 T.S. 700

FOR THE MONTH OF APRIL

AIRCRAFT Type & Number TIME CREW DUTY DETAILS OF SORTIE OR FLIGHT REFERENCES. UP W. (Capt) Bombing
L. (Nav)
N. (bomb) VILLENBUVE
W. (W.Op) ST GEORGES.
A. (F/Eng) F/L.Murray, F/S.Pierce, F/C.Cooper, Sgt.Freer, Sgt.McIlroy, 26/4/44 Halifax, 111. 21 51 03 13 L.V. 874. The primary target was attacked and bombed at 00 47 hours, from a height of 12,000 feet, Bombed centre of fires and

Sgt. No. 1970. A. (F. No. 1971). Secretary of the second in Sgt. No. 1970. Same and the second in Sgt. No. 1970. Same and second in Sgt. No. 1970. Same and second in Structure of the second in Sgt. No. 1970. Second of the second in Structure of the second in Struc
Set_Bloollary, A. [7]Seq) Set_Bloollary, C. [2,14] P/O.Seunderson, C. (L.U.) 26/A/AL Halifax, 111. 509407,3/8, Elliciason, (Capt) Bombing 22.06 L.V. 675. 12/655, P/O. Path. 4. (No.) 22/A/AL Halifax, 111. 509407,3/8, Elliciason, (Capt) Bombing 22.06 L.V. 675. 12/657, P/O. Path. 4. (No.) 26/A/AL Halifax, 111. 7/L.Domes, B. (Capt) Bombing 21.52 05.02 L.V. 675. P/O. Alderson, L. (2.0.) 26/A/AL Halifax, 111. 7/L.Domes, B. (Capt) Bombing 21.52 05.02 L.V. 675. P/O. Alderson, L. (2.0.) 26/A/AL Halifax, 111. 7/L.Domes, B. (Capt) Bombing 21.52 05.02 P/S. Sherring, A. (Semb) VILLENGUVE 7. (No.) P/S. (Serving) A. (Semb) VILLENGUVE 7. (No.) P/S. (No.) P/S. (No.) Res. (No.) Res. (No.) Aus. (No.) L.V. 676. P/O. Alderson, R. (R.) L.V. 676. P/O. Alderson, R. (R.) Res. (No.) Res.
Sgt. Mileon, C. (7.16.) 10. Sgt. Mileon, C. (1.16.) 10. Sgt. Mileon, C.
Set_MoIroy, A. (5/Mn) Set_Millons, C. (10.) Set_Millons, C. (10.) Set_Millons, C. (10.) Set_Millons, C. (10.) Larget area. 26/M/M. Halifax,111. 509407,F/S.Wilkinson, (Capt) Bombing 22.06 L.V.673. 4/665. 5/0,bml, into (Mn) VILLEMBUVA Aust/17201/F/S.Summon, F. (Mn) L.V.673. 5, Summon, F. (Mn) Gart) Bombing 21.52 26/M/M. Halifax,111. 7/L.Downs, B. (Capt) Bombing 21.52 26/M/M. Halifax,111. 7/L.Downs, B. (Capt) Bombing 21.52 26/M/M. Halifax,111. 7/S. Shearwin, A. (Semb) VILLEMBUVE from a height of Sy000 feet, Bombed on Green Y.I. S. on ground, Fires on star of target area, and a large smount of smoke, 26/M/M. Halifax,111. 7/L.Downs, R. (S.C.) Aust/V.O.Downs, R. (S.C.) Set_Jup, G. (5/Mn) Aust/V.O.Downs, R. (S.C.) Aust/V.O.Downs, R. (S.C.) Aust/V.O.Downs, R. (S.C.) Set_Jup, G. (5/Mn) Set_Lintworthy, G
Sc. Molifor, 1. (5/Mol) Sc. Molifor, 2. (5. Mol) Sc. Molifor, 3. (5. Mol) Sc. Molifor, 3. (5. Mol) Liv. 673. (1. 565, 7. 6. Bell) Liv. 673. (1. 565, 7. 6. Bell) Liv. 673. (1. 565, 7. 6. Bell) Aug. 1750. Williamson (Capt) Bombing 22.06 Mil S SI N G. Mi
Sgt.Nollroy, A. (F/Eng) Sgt.Nollroy, A. (F/Eng) Sgt.Nilson, C. (Rit.) P/O.Saumderson, G. (MU) 107665; F/O.Bell, A. (Mav) 107665; F/O.Bell
Spt.Nollroy, A. F/ang point between two spot fires, Quite large fires seen in Spt.Wilson, C. (R.G.) F/C. Saunderson, C. (Liu.)
point between two spot fires, Quite large fires seen in St. Wilson, C. (1.6), P/C. Saunderson, F. (1.6), P/C. Saunderson, F. (1.6), P/C. Saunderson, F. (1.7), P/C. Saunderson, F. (1.7), P/C. Can. 125614, P/C. Banbing 21 52 03 02 26/4/44 Halifar. 111. P/L. Downs, B. (Capt) Bombing 21 52 03 02 1. V. 575. P/C. Alderman, L. (2nd Fit) N. Z. F/S. Hendry, M. (New) P/S. Ganget, F. (1.7), P/C. Saunderson, F. (1.7), P/C. Can.
Sgt.Nolloy, A. F.Es. Sgt.Nolloy, A. F.Es. Po. Saunderson, C. R.G. Po. Saunderson, C. M.U. 126/4/44 Halifar, 111. 1509407, F/S. Wilkinson (Capt) Bombing 22.06 L.V. 875. 147665, F/C. 2811, A. (Nev) 1398275. Sgt. Carraway, B. Bomb VILLENBUVE Aus.147520, F/S. Samsson, F. (W.O.) ST. CRCCE 16045938ct. Fell. J. (F/Eng) Can. 190659. Sgt. Dyment, L. R.G. Can. 1926614, P/O. Raby. W. (M.U.) 26/4/44 Halifar, 111. F/L. Downs, B. (Capt) Bombing 21.52 03.02 L.V. 875. F/C. Alderman, L. (2nd Fit) N.Z. F/S. Hendry, W. (Nev) F/S. Sherwin, A. (Bemb) VILLENBUVE From a height of 3,000 feet, Bombed at 00.47 hours, B. (F/Eng) Aus. W. O. Dawson, R. (R.G.) Aus. W. O. Joiner, F. (M.U.) The primary target was attacked and bombed at 10 are amount of smoke. The primary target was attacked and bombed at 00.45 hours, F/S. Januelson, A. (Bomb) VILLENBUVE From a height of 3,000 feet, Bombed on Green T.I. s. on ground. Fives on star of target area, and a large amount of smoke. 26/4/44 Halifar, 111. F/L. Broadhurst, J. (Gapt) Bombing L.V. 876. F/L. Januelson, A. (Bomb) VILLENBUVE The primary target was attacked and bombed at 00.45 hours, F/S. Januelson, A. (Bomb) VILLENBUVE The primary target was attacked and bombed at 00.45 hours,
Sgt.Mollroy, A. F. Eng) Sgt.Mollroy, A. F. Eng) Sgt.Mollroy, A. F. Eng) Sgt.Mollroy, A. F. Eng) Sgt.Mollroy, C. (R.C.) P/O.Saunderson, C. (M.U.) 26/4/44 Halifax.111. 509407.F/S.Wilkinson, (Capt) Bombing 22.06 L.V.875. 147665. F/O.Bell, A. (Nav) 159827.5.Sgt.Garraway, B Comb VILLENBUVE M.I. S. SI. N.G Aus. 1/17.20.F/S.Spmpson, F. (W/Op)ST CECKOE 1684593Sgt.Fell, J. F/Eng Can. 190695.Sgt.Dyment, L. (R.C.) Can. 190641.F/O.Raby, W. (Mav) L.V.875. P/O.Alderman, L. (2nd Flt) The primary target was attacked and bombed at 00 47 hours, P/S. Cherwing, L. (2nd Flt) The primary target was attacked and bombed at 00 47 hours, P/S. Sherwing, A. (Bemb) VILLENBUVE Sgt.Jupp, G. F/Eng) Aus. W/O.Joiner, F. (M/O.) ST GEORGES Aus. W/O.Joiner, F. (M/O.) AUS. W/O.Joiner, F. (M/U.)
Sgt.Wilson, C. (R.G.) P/O.Samderson, C. (M.U.) Larget area; Point between two spot fires, Quite large fires seen in target area; P/O.Samderson, C. (M.U.)
Sgt.Mollroy, A. (F/Eng) Sgt.Mollroy, A. (F/Eng) Sgt.Wilson, C. (R.G.) P/o.Saunderson, C. (M.U.) 26/4/44. Halifax,111. 15094.07.F/S.Wilkinson, (Capt) Bombing 22.06 L.V.875. 14,7665. F/O.Bell, A. (Nav) 1398275.Sgt.Garraway, D. (Bomb) VILLENBUVE M. I. S. SI. N. G. Aus., 17520.T/S.Sampson, F. (Wop)ST GEORGE 16845935gt.Fell. J. (F/Eng) Car., 196955.Sgt.Dyment, L. (R.G.) Can., 126614.P/O.Baby. W. (M.U.) 26/4/44. Halifax,111. F/L.Downs, B. (Capt) Bombing 21.52 03.02 L.V.875. P/O.Atdayman, L. (2nd Pit) N.Z.F/S.Hendry, W. (Nav) F/S.Sherwin, A. (Bemb) VILLENBUVE F/S.Sherwin, A. (Bemb) VILLENBUVE F/S.Sherwin, A. (Bemb) VILLENBUVE From a height of 8,000 feet. Bombed on Green T.I.s. on ground. Fires on star of target area, and a large amount Sgt.Jupp, G. (F/Eng) Aus. W. (O.Dawson), R. (R.G.)
Sgt.Mollroy, A. F. Eng. Sgt.Wilson, C. R. C. P/O.Saunderson, C. (M. U.) 26/4/44
Sgt.Mollroy, A. (F/Eng) Sgt.Wilson, C. (R.C.) P/C.Saunderson, C. (M.U.) 26/4/44 Halifax, 111. 509407.F/S.Wilkinson, (Capt) Bombing 22.06 L.V.873. 147665. F/C.Bell, A. (Nav) 1398273.Sgt.Carraway, B (Somb)VILLENBUVE 1684693Sgt.Fell, J. F/Eng Can. 190695.Sgt.Dyment, L. (R.G.) Can. 126614.P/O.Raby. W. (M.U.) 26/4/44 Halifax, 111. F/L.Downs, B. (Capt) Bombing 21.52 03.02 L.V.873. P/C.Alderman, L. (2nd Flt) N.Z.F/S. Hendry, W. (Nav) From a height of 8,000 feet. Bombed on Green T.I.s. on
Sgt.Nollroy, A. F/Eng) Sgt.Wilson, C. (R.G.) P/O.Saunderson, C. (M.U.) 26/4/44. Halifax.111. 1509407.F/S.Wilkinson, (Capt) Bombing 22.06 L.V.875. 14,7665.F/O.Bell, A. (Nav) 1398275.Sgt.Carraway, D. (Bomb) VILLENBUVE Aus.1.77520.W/S.Sampson, F. (W/Op) ST CEORCE 1684693Sgt.Fell, (R.G.) Can. 190695.Sgt.Dyment, L. (R.G.) Can. 190695.Sgt.Dyment, L. (R.G.) Can. 126614.P/O.Raby. W. (M.U.) 26/4/44. Halifax.111. F/L.Downs, B. (Capt) Bombing 21 52 03 02 L.V.875. P/O.Alderman, L. (2nd Plt)
Sgt.Nollroy, A. (F/Rng) Sgt.Wilson, C. (R.C.) P/O.Saunderson, C. (M.U.) 26/L/LL Halifax,111. 1509L07.F/S.Wilkinson, (Capt) Bombing. 22 06 L.V.875. 147665.F/O.Bell, A. (Nav) 1398273.Sgt.Garraway,D(Bomb)VILLENBUVE Aus.17520.F/S.Sampson, F. (W/Op)ST GEORGE 168L593Sgt.Fell, J. (F/Eng) Can.190695.Sgt.Dyment, L. (R.G.) Can.126614.P/O.Raby, W. (M.U.)
Sgt.Mollroy, A. (F/Rng) Sgt.Wilson, C. (R. C.) P/O.Saunderson, C. (M. U.) 26/4/44 Halifax.111. 1509407.F/S.Wilkinson, (Capt) Bombing 22 06 T.V.875. 14.7665. F/O.Bell, A. (Nav) 1398273.Sgt.Garraway, D Bomb VILLENBUVE Aus.117520.F/S.Sampson, F. (W/Op)ST GEORGE 1684695Sgt.Fell, J. (F/Eng) Can. 190695.Sgt.Dyment, L. (R.C.) Can. 126614.P/O.Baby, W. (M.U.)
Sgt.Mollroy, A. (F/Eng) Sgt.Wilson, C. (R. C.) P/O. Saunderson, C. (M. U.) 26/4/44 Halifax.111. 1509407.F/S.Wilkinson, (Capt) Bombing 22.06 L.V.875. 147665. F/O.Bell, A. (Nav) 1398273.Sgt.Carraway,D (Bomb) VILLENBUVE Aus. 17520.F/S. Sampson, F. (Wop) ST CEORCE 684693Sgt.Fell, J. (F/Eng) Capt. 190695.Sgt.Dyment. L. (R.C.)
Sgt.Mollroy, A. (F/Eng) point between two spot fires. Quite large fires seen in target area: P/C.Saunderson, C. (M.U.) 26/h/44
Sgt.Nollroy, A. (F/Eng) Sgt.Nollroy, A. (F/Eng) Point between two spot fires. Qhite large fires seen in target area. P/O.Saunderson, C. (M.U.) 26/4/44. Halifax.111. 1509407.F/S.Wilkinson, (Capt) Bombing 22.06 1. U. 673. 147665.F/O. Bell. A. (Nav)
Sgt.Mollroy, A. (F/Rng) point between two spot fires. Qhite large fires seen in Sgt.Wilson, C. (R.C.) P/O.Saunderson, C. (M.U.)
Sgt.McIlroy, A. (F/Rng) point between two spot fires, Qhite large fires seen in target area. p/0.Saunderson, C. (M.U.)
Sgt.Mollroy, A. (F/Eng) point between two spot fires. Quite large fires seen in set.Wilson. C. (R.C.) target area.
from a height of 12,000 feet. Bombed centre of fires and
L.V. 874. F/S. Pierce, L. (Nav)
26/4/44 Halifax.111. F/L.Murray, W.(Capt) Bombing 21 51 03 13
DATE AIRCRAFT CREW DUTY Type & Number Up Down Refe
(*13792-9511) WL 12899-1384 1500 1/44 T.S. 700 FOR THE MONTH OF APRIL 19/14 T.S. 700
By To go Talland
DETAIL OF WORK CARRIED OUT 70 78 SQUADRON, APPLE BREIGHTON. SECRET PAGE NO. 35

	PUBLIC RECORD OFFICE	1	2	3	4	5	6
AIR 27/6			Lu	1	 	2	П
COPYRIGHT - NOT TO B	E REPRODUCED PHOTOGRAPHICALLY	WITHOUT	PERMI	SSION			



DATE	AIRCRAFT	CREW		DUTY	1	Гиме	DETAILS OF SORTIE OR FLIGHT	REFERENCE
DATE	Type & Number	CREW		DOTY	Up	Down	DETAILS OF SORTIE OR FLIGHT	REFERENCE
26/4/44	Halifax.111.	F/S, Wilson, F/O. Peterson.	D, (Capt)) Bombing	21 55	0 3 00		
		F/S, Chisholm, F/S, Henderson,	J. (Romb)	VITTEMETIVE			The primary target was attacked and bombed at 00 45 hours, from a height of 11,000 feet. Bombed on Red T.I.s.	4
		Sgt, White,	W. (F En	g)			concentrated bombing in target area and North of central	•
	L'A'RE' Can	Sgt, Butler, Bgt, LeBlanc,	D. (R.G. T. (M.U.				line.	
26/4/44	Halifax,111,0m	w/O_Claes.	T. (Capt	Bombing	21 57	03 19		
-0/4/44	L.V.957.	F/O.Daw,	(Mb.v.)	Bombing				
		Sgt.Gaylor,	-A: (W/Op	VILLENEUVE ST GEORGES			The primary target was attacked and bombed at 00 46 hours, from a height of 12,000 feet. Bombed Red T.I.s. on ground.	
		Sgt: Harrison;	S. (F/Eng	g)			Bombed manually. Two big explosions in target area, and many large fires seen in target area.	
	n'a plat	Sgt.Drewett,	W. (M. U.				many targe tires seen in carget areas	
Edglish .	Ballina, 111.	Variational,	3. (24 (24)	Ald by US	55 (2)	GP 35/4		
26/4/44	Halifax.111.	Sgt.Prince, Sgt.Waddell.	M. (Capt)) Bombing	22 06	03 35		
		F/O. Nelson, Sgt. Nicholson,	L. Bomb	VILLENEUVE ST GEORGES.			The primary target was attacked and bombed at 00 53 hours, from a height of 12,000 feet. Dombed position of cluster	
		Sgt. Butler	C. (F/Eng	3)			of Red T.I.s. Good concentration of fires springing up	
		Sgt. Sheerin, Sgt. Raper,	B. (R.G.)	1 1 1 1 1 1 1 1 1 1 1 1 1 1 1 1 1 1 1				
	712111121		1.6	(F)				
26/4/44	Halifax, 111Can			Bombing	22 03	02 13		
	L.K. 849. Can	Sgt. Harrison, Sgt. Northey,	W. (Nav) L. (Bomb)	VILLENEUVE	1 15 11		The primary target was attacked andchombed at 00 45 hours,	
***************************************	Aug.	Sgt.Cameron		ST GEORGES.			from a height of 11,000 feet. Target identified by Red T.I	. S.
	Can	Sgt. Yeatman, Sgt. Fitzgerald,	A. (F/Eng.				and Green markers, and hombed on same, Lerge fires seen in target area. The aircraft crashed landed at Friston on return	n
	· · · · ·	Sgt. Steevesy-	L. (M.U.)				with no injury to orew.	
SERVICE SERVICE	**************************************							LEED TO MINISTERNAL PROPERTY AND ADDRESS OF THE PROPERTY A
27/4/44	Halifax, 111 Car	.P/O.Bentson,	N. (Capt)	Bombing	23 41	04 16		
	L.K. 848.	F/O. Erricker,	W. (Bomb)	MONTZEN			THE CO. 200.	
		Sgt. Buchanan, Sgt. Yaxley.	D. (W/Op)	. ·			The primary target was attacked and bombed at 01 35 hours,	
	000	Sgt.Scott,	J. (R.G.) R. (M.U.)	ATTEMATI			from a height of 14,500 feet. Target identified by Green	
ceturant	20375/E*44*	Sgt.Glionrist,	He (M. U.)	autav.	T SI N	i ta se	Red and Yellow T.I.s. Bombed mean point of three Green T.I. forming triangle as instructed by master bomber. Fires seen Believed to be workshops.	
	TABLE OF THE REAL PROPERTY.						DOTTO OC. DO MOLKBYODDS	

FORM 541.

DETAIL OF WORK CARRIED OUT By No 78 SQUADRON BREIGHTON,

SECRET

PAGE No. 358

(*12761-9511) Wt. 22229-1124 70M 8/43 T.S. 700 (*13799-9511) Wt. 44067-3384 150M 1/44 T.S. 700 FOR THE MONTH OF APRIL 1944.

DATE	AIRCRAFT Type & Number	CREW	Dury	T	IME	P C P	
- 500	1 YPE & NUMBER			UP	Down	DETAILS OF SORTIE OR FLIGHT	REFERENCES.
27/4/44	Halifax, 111.	S/L.Kentish, J.(Cs. F/S.Westlev. E.(Ns.	pt) Bombing	23 38	04 14	the substitute of the substitu	
-		F/O.Griffiths, L. (Bo	mb) MONTZEN			The primary target was attacked and bombed at 01 39 hours,	
duitable :		Sgt.Moss, K. (F/	Eng)			Red Green Yellow T. I. s. Bonhed cluster of Yellow T. I. s.	

0.444		F/O.Brricker, Bgt.Buchenan, Sgt.Yaxley, Sgt.Scott, Sgt.Gilchrist,	N. (Bomb) D. (W/Op) R. (F/Eng J. (R. G.) R. (M. U.)	MONTZEN) .			The primary target was from a height of 14,500 Red and Yellow T.I.s. B forming triangle as in Believed to be workshop	ombed mean point of three structed by master bombe	e Green T.I.
INVE	AND	L 22				an wa	Annaed out esa esa esta esta, esa esa esta esta e esa esa esta esta esta esta esta esta es	SECRET	Sec. 8
(*12761—9511)	WL 22229—1124 70M 8/43 WL 44057—3384 150M 1/44	T.S. 700		D By No.	TION: ETAIL OF 78 SQUAD	WORK C	CORD BOOK CARRIED OUT	SECRET	PAGE NO.
(*13799—9511) Date	AIRCRAFT	CREW		DUTY		IME		s of Sortie or Flight	REF

D	AIRCRAFT	CREW		Dury	1000	IME	DETAILS OF SORTIE OR FLIGHT	REFERENCE
DATE	Type & Number	CREW		2011	UP	Down		
7/4/44	Halifax, 111.	S/L.Kentish, F/S.Westley.	R (Nav)) Bombing	23 38	04 14		
		F/O.Griffiths, Sgt.Wiggleswort	L. (Bomb) MONTZEN			The primary target was attacked and bombed at 01 39 hours, from a height of 14,000 feet. Target identified by T.I.s.	
		Sgt.Moss,	K. (F/En	ig)			Red Green Yellow T.I.s. Bombed cluster of Yellow T.I.s. as	
		Set. Welburn.	N. (R. G. E. (M. U.	{			indicated by master bomber, Dombing improved as attack delegated.	
ZKY XKY		Sgt. Hawsford,	E. M. U.	1		·····	Controlled	
7/4/14	Halifax, 111, Can	E/O Hoffman	W (Cent) Bombing	23 44	04. 17		
(/ 4 2+/-1-	L.K. 829.	T/O.B.17	W. (Nev.)					
		F/O.Collier,	R. Bomb	MONTZEN			The primary target was attacked and bombed at 01 40 hours from a height of 14,300 feet. Target identified by Red Tello	······
	To Jackson	Sgt.Barker,	J. (W) OP K. (F/Er	ug)			and Green T. F. s. Bombed on Green and Yellow T.I.s. as instru	oted
		Sgt.Marlet.	G. (R.G.)			by Master bomber, Fairly good concentration of T.I.s.	
	Can	Sgt.Laing,	R. (M. U.	1				
6.61		76 67 1 11	6	A) Baldada -	23 47	03 53		
14/44	Halifax. 111Gan	F/S.Christianso	····P·································	***************************************	25 41	0) 55	3	•
	Can	Sgt.Liston,	M. (Bomb) MONTZEN			The primary target was attacked and bombed at 01 30 hours, from a height of 13, 500 feet. Target idebtified by Green	
		T/S.Hale, Sot.Davidson.	A. (W/OP)			and White and Master Bomber. Bombed on concentration of White	9
	Can	Sgt.Fleet,	K. (R.G.)			illuminating flares as instructed by master bomber , Fairly good size fire seen in target area after bombing.	
		Sgt.Darani,	н. (м. и.)			good size fire seen in target area after brankings	
7/4/44	Halifax, 111, Aus	F/S. Buchanan.	s. (Capt) Bombing.	23 45	OL 12		
1 4 44		F/O.Rayment,	"F" (Nav)				The primary target was attacked and bombed at 01 35 hours,	
		F/S.McKenzie,	J. (W/Op	MONTZEN			from a height of 14.500 feet. Target identified by Red and	
7.		Sgt.Bailey.	W. (F/Er	g)			Vellow T. T. s. Green T. T. in bomb/sight as directed by Master	c
		Sgt. Harmer,	J. (R.G. J. (M.U.	}			Bomber, Some scattered bombing, but fair concentration of Bombs on Tyles.	
	E-T'S' S'A	Sgt.McCannoh,		,				
/4/44	Halifax, 111.	F/L.Broadhurst,			23 24	03 56		
	L.V.869.	F/L. Sanders,	R. (Nav)				The primary target was attacked and bombed at 01 32 hours,	
		F/S.Jameson, F/S.Phillips,	N. (W/Ox	5)			from a height of 14.000 feet. Target identified by T.I.s. Gre	en
		Sgt.Larkworthy,	G. (F/Er	ıg)			and white, Bombed on centre of cluster of whites as instruc- by Master Bomber, T.I.s. well concentrated . No fires seen.	sed
		Sgt.Evans, Sgt.Freemantle,	L. (R.G. J. (M.U.	}			by Master Domber, T.1.S. Well Combendrated . No lives Seen.	
				•				
	12 2 2 4 4 t .	No.	. 10			161.16		
	LEVENCE ANDRESS							306 (20)
		•••••				***************************************		6

	PUBLIC RECORD OFFICE	1	2	3	11	5	- 2
Reference:-		1 1	1		- 1		
AIR 27/66	31			,		3	
/	15.00	1111	11	1 11	111	11	1



DATE	AIRCRAFT	CREW		DUTY		IME	DETAILS OF SORTIE OR FLIGHT	REFERENCE
	Type & Number				UP	Down		
27/4/44	Halifax, 111,	F/S, Carter, F/S, King,	D. (Nav)) Bombing	23 35	0406		
		Sgt.Pinkerton,	F. (Bomb	MONTZEN			The primary target was attacked and bombed at 01 34 hours, from a height of 44,500 feet, Target identified by T.I.s.	
		Sgt.Crompton,	J. (F/En	g)			Red and Green and H2S Fix. Bombed on centre of several	
		Sgt. Brackley,	A. (R.G.	}			greens T.I.s. as indicated by Master Bomber. 3 X 1,000 lb	
		Sgt.Raynes,	F. (M. U.)			hung up over target area and was later jettisoned safe.	
45.2	Wat Male	/a Senatorya		Contracting the second		N - 10		
27/4/44	Halifax, 111Can		F. (Capt)	Bombing	23 29	03 25		
	L.V.939	F/S. Woodward,	J. (New)	MONTZEN			Brimer think may attacked and banked at 04 77 hours	
	Can	F/S.Preece, W/O.Harvey.	T. Bomp	MONTZISN			Primary target was attacked and bombed at 01 33 hours, from a height of 13m 500 feet. Target identified by P.F.F.	
		Sot Evans	W. (W/Op K. (F/En	7)			procedure and Master Bomber. Rombed om Green and Yellow	
		Sgt. Hamlyn, Sgt. Carcy Woody	E. (R.G.				T.I.s. A/C was damaged by fighters, Navigator and Bombaimer	
		Sgt. Carcy-Woody	D. (M. U.)			baled out over Enemy territory.	
	5151581	, ,						
27/4/44	Halifax, 111. Aus	.F/L.MoGregor,	E. (Capt)	Bombing	23 20	03 07		
	L.V. 788. Car	P/O.Kirner	P. (Nav)	MONTER .			The primary target was attacked and bombed at 01 30 hours.	
		F/S. Smither,	W. (W/Op)	MONTABLE			from a height of 12,000 feet, Target identified by Red and	
		P/C.Pattison	W. FEng	()			-Creen T.I.s. markers and illuminating flares, Did not bomb	
		P/O.Stark,	A. (R.G.)				on markers, as A/C was attacked by E/A. one minute before	
		F/C.Palmer,	J. (M. U.)				reaching target area, all bombs were jettisoned in target	rea.
27/4/44	Halifax.111.	F/L.Bennett.	S. (Cant)	Bombing	23 27	03 51		
-W.W. 33		P/O. Gorley.	W. (Nav)					
		E/O. Officer.	H. (Bomb)	MONTZEN			The primary target was attacked and bombed at 01 32 hours, from a height of 14,200 feet. Target identified by Red Green	
		Sgt.Wright,	C. (W/Op)				and Yellow T.I.s. Bombed on Yellow and two Green T.I.s.	
		Sgt. Hawthorne, P/O. Herbert,	R. (F/Eng	.)			as indicated by Master Bomber. Good concentration of T.I.s.	34
		F/S. Bongard,	K. (M.U.)				and bomb bursts.	
7/4/4/4			-4 10 FE			900		
27/4/44	Halifax, 111.	F/L. Gordon-Davis	J. (Capt) Bombing,	23 22	03 36		
	L.V. 795. Can.	F/O. Sait.	F. (Nak)					
		Sgt.law, F/S.Gillam,	C. (Bomb)	MONTZEN			The primary target was attacked and bombed at 01 32 hours.	
		Sgt. Stark.	K. (W/Op) J. (F/Eng	1		194 Jak	from a height of 14,100 feet. Target identified by Green Y- ellows and Master Bombers whites, also Yellow flares,	
		Sgt. Wahbon	B. (R.G.)	1 Witness			Bombed on Green T.I.s. in centre of whites on ground. Markens	1
	7.4. 17.		E. (M.D.)				well concentrated, Bomb bursts seen on T.I.s.	
70.44	160,000,111,000	By Tests of				EG. 31, 3		

DETAIL OF WORK CARRIED OUT


By No 78 SQUADRON, BREIGHTON.

SECRET

DATE	AIRCRAFT	CREW	DUTY	1	Гиме	D 0 0	
	Type & Number		Jun	UP	Down	DETAILS OF SORTIE OR FLIGHT	References.
27/4/44	Halifax, 111.		ot) Bombing	23 30	04 04		
	L.V.901	F/S.Crosby, H. (Box	nb) MONTZEN			The primary target was attacked and bombed at 04 33 hours.	
		Sgt.Herring, R. (W/C	ing)			from a height of 14,000 feet, Target identified by Red Gree Yellow T.I.a. Bombed on cluster of Greens and Vellor T.I.	

							2 2 2 2 2 2 2 2 2 2 2 2 2 2 2 2 2 2 2	10 mg 10 mg
	H.V. 199 Can	Sgt.Law,	C. (Bomb)	MONTZEN			The primary target was attacked and bombed at 01 32 hours. from a height of 14,000 feet. Target identified by Green Y-	
		F/S.Gillam,	K. (W/Op) J. (F/Eng					
		Sgt.Stark.	J. (F/Eng B. (R.G.)	}			The state of the state of william of the state of the sta	
		Sgt. Wahbon, Sgt. Charles,	E. (M.D.)				well concentrated, Bomb bursts seen on T.I.s.	
10/11/22	Statistics, 511,	Bararan,	11.0	Co print	100			
02/10/01	ļ						DENASTA SOURCE OF BUTAN	415
	THE RESERVE AND ADDRESS OF THE PARTY OF THE	Cumin		17		office and a second		
							The state of the s	
	The same and the set						SECRE!	
	•						women ord-	
							COVER DOOR	will 5H
				TERR	ATION	S RE	CORD BOOK	CA.F. FORM 541.
184 (m) (m (3 m)				OI LIN			ARRIED OUT	
					No 78 SQUI			359
	A CONTRACTOR OF THE PARTY OF TH		1	Ву	No to adm	DRON, DR	PAGE NO	
(*12761—951 *13799—951	1) Wt. 22229—1124 70M 8/4 1) Wt. 44067—3384 150M 1	3 T.S. 700 44 T.S. 700		For	THE MONTH OF	APRIL	19. <u>L/L</u>	
	AIRCRAFT			Dur	1	IME	DETAILS OF SORTIE OR FLIGHT	References
DATE	TYPE & NUMBER	Crew		DUTY	UP	Down		
					07.70	01 01		
27/4/44	Halifax.111.	P/O.Boswell, F/S.Steel;	5. (Capt)) Bombing	23 30	04 04		
	L.V.901	F/S.Crosby	H. (Bomb)	MONTZEN			The primary target was attacked and bombed at 01 33 hours,	
		Sgt.Herring.	R. (W/Op)			from a height of 14,000 feet; Target identified by Red Gree Yellow T.I.a. Bombed on cluster of Greens and Yellows T.I.s.	n and
		Sgt. Holcombe.	J. (F/En	g)			as indicated by master bomber. Good concentration of T.I.s.	
	· · · · · · · · · · · ·	Sgt. Chittenden	H. M. U.	<u> </u>			-	
32.6.0								
27/4/44	Uolifor 111 (an.F/S.McLear,	M. (Capt	Bombing .	23 46	04 20		
21/4/44	M. Z. 557.	LT. Evans,	C. (Nav)				The primary target was attacked and bombed at 01 38 hours,	
	Car	n. Sgt.Kelley,	S. (Bomb	MONTZEN			from a height of 14. 500. feet. Target identified by Red	
		F/S.Comor, Sgt.Davies,	R. (W/Op	g)			and green T. T.s. followed by Yellows. Bombed on mean centre	
	Car	n.W/O.Woods,	E. (R.G.	7			of three four green T.I.s. Two fires seen short of target, to North West, but nothing seen in target area except bomb	
		- F/S, Angus,	J. (M. U.)			bursta.	
		• 3	•	3				
27/4/44	Halifax.111.	F/L.Murray,	W. (Capt) Bombing	23 33	04:02		
	L.V.874.	F/S.Pierce, F/O.Cooper.	L. (Nav)) MONTZEN			The primary target was attacked and bombed at 01 35 hours,	
	-	Sgt.Freer,	W. (W/Op)			from a height of 15,000 feet. Target identified by Green an T.I.s. and H2S visual, Bombed on mixed Green and white T.I.	d white
	4	Sgt. MoIlroy,	A. (F/En	g)			(centre) as ordered by Master Bomber.	-
		Sgt. Wilson, P/O. Saunderson	O. CH. U.	\$				
07/1/11	Halifax.111.	F/L.Downs,	B (Cant) Bombing	23 31	03 55		
27/4/44		MZ.F/S. Hendry,	W. (Nav)) MONTZEN				
		F/S.Sherwin.	A. (Bomb	MONTZEN			The primary target was attacked and bombed at 01.33 hours, from a height of 14,500 feet. Target identified by Green	
		F/S, Gerget,	F. (W/op G. (F/En	7)			and Yellow T. I. s. and H25. Bombed on one Green T. I. seen	
	Au	Sgt.Jupp, s.W/ODawson,	R. (R.G.)			to cascade at 01 32 hours, Haze prevented observation of	
92000	Au	s.W/O.Joiner,	F. (M. U.)		1	results.	
27/4/44	Halifax, 111.	F/L. Watson,	J. (Capt) Bombing	23 34	02.26		
	L.V. 876.	F/O.Burgess,	B. (Nav)) MONTZEN			This aircraft returned early owing to Port Inner Egine U/S. Furthest point reached was 51 471/03 59E, and 11 bombs	
		P/O.McKenzie, P/O.Harrington	n. R. (W/OD	S			were jettisoned safe at position given 51 36N/03 32E. at	
	-	F/O:Clayton,	D. (F/En	g)			a height of 14,000 feet.	6.531
	Ca	n.P/O.Woodward,	A. (R.G.)				
	1 N. 150	Sgt. Hannay,	L. (M.U.	•				
THE STATE OF	100100,114	TAND BOALES	200					
Amountain							THE REAL PROPERTY OF THE PROPE	Torna 154
TO TOUR				13848				53
			-					

PUBLIC RECORD OFFICE	1	2	3	4	5	6
Reference:-			\perp	\perp	4	_
AIR 27/661	1 7 7	fa e	1	v Fr	2	1.1



		The state of the s		11	ME	DETAILS OF SORTIE OR FLIGHT	REFERENCE
DATE	AIRCRAFT Type & Number	Crew	Duty	UP	Down		
27/4/44) Bombing	23 25	03 49	2 + 0/ 70 house	
		T/O' McNabney. J. (Bomb) Montzen			The primary target was attacked and bombed at 01 32 hours from a height of 14,000 feet. Target identified by T.I. Gr	en
		F/S.Parton, W. (W/O) Sgt.Cadman, A. (F/E)	ng)			and white flares, Bombed on T.I.s. Green To North West of of two bunches as instructed by Master Bomber.	
		Sgt. Millico, G. (R.G. Sgt. Firth, J. (M.U.)			or two bundles as illistrations of	
	75. 550°	Sguerarule occurso	AT THE BELLEVILLE		65.65		
7/1/12	Halifax, 111.) Bombing,	23 36	04-00		
27/4/44	TOTO CAN	Inda Turkeway	MONTZEN			The primary target was attacked and bombed at 01 333hours,	ď
		F/S. Henderson, J. (W/O				from a height of 14,000 feet. Target identified by Green an Red Ti.s. on ground and H2S. Bombed on three Greens, two	
		Bgt. White. W. (F/R) Sgt. Butler, D. (R.G.)			Red Tiss. on ground and transport on ground Bombs seen bursting, on T.I.s.	
	Can	Sgt.LeBlane, T. M.U.	,}				
1.0		w/o Gloog T (Con	t) Bombing	23 39	04. 07		
27/4/44	Halifax, 111. Aus	F/O.Daw, C. [Nav) MONTZEN			The primary target was attacked and bombed at 01 36 hours,	
		Sot. Haves. A. (W/O	p)			The primary target was attacked at the primary target was attacked and region of 14,400 feet. Target identified by Gree Recand Yellow T.I.s. Bombed on Green T.I.s. on ground, No fire	9 S
	<u> </u>	Sgt. Harrison, S. (F/E Sgt. Drewett, A. (R.G	ag.)			or explosions seen.	
		Sgt. Barl, E. (M. U	.)		1		
North Property	151 - 351	· · · · · · · · · · · · · · · · · ·	t) Bombing,	23 43	04 10		
27/4/44	Halifax, 111.	Bgt. Waddell, M. (Nay				The primary target was attacked and bombed at 01 33 hours,	
	Can	Bot Nicholson, B. (W/O	b 5			from a height of 14,000 feet Target identified by Green T.I.s. also Red and Yellows. Bombed on Green T.I.s. on	
		Sgt. Sheerin, B. (R.G	ng)			ground, Big fires seen in marshalling yards.	
		Sgt.Raper, S. M.U					
-02 1 27 1							
70/1/11	He3ide- 414 Co	n.F/G.Bentson, N. (Cap	t) Bombing	21 50	02 25	.3	
30/4/44	L.K. 847. Ca	F/O.Erricker, W. Bon	70 .			The primary target was attacked and bombed at 23 59 hours;	200
		Sot. Buchanan. D. (W/C	(dt			from a height of 13,000 feet; Target identified by fires a Yellow T. I.s. and bombed on same no results being observed	TICL .
	37 A*S61	Sgt. Yarley, R. F/F	.)				
33/19/11	- Ce	n Sgt. GilchristyR. (M.)	,				
			T PRILL TO		TANK	PERMIT OF SHEET OF STREET	- Constant

RAN.

DETAIL OF WORK CARRIED OUT

By No 78 Squadron Breighton,

SECRET

PAGE No. 360

	AIRCRAFT		Duty	T	IME	DETAILS OF SORTIE OR FLIGHT	REFERENCES.
DATE	Type & Number	Crew	DUIY	UP	Down	DETAILS OF COALS OF LEGIS.	
30/4/44	Halifax.111.Aus	.P/O.McLellan, A. (Cap	t) Bombing	21 45	02 11		7
	L.V. 815. Au	s SgtPhillips, M. (Nev.)			The primary target was attacked andc bombed at 23 57 hours,	
	AUS	S.F/S.Brown, L. (W/O)	9)	1	The second second	from a height of 13,000 feet; Target identified by spot markers, and visually by bend in river. Bombed on Green	
	· · · Aus	F/S. Adams. H. (R.C.	.)			spot markers, hree good fires seen on leaving Target stee.	BANK BUTTON

		Sgt. Yarley, R. F/En. Sgt. Scott; J. R.G.				Yellow T.I.s. and hombed on same no results being observed.	
	Cer	Sgt. GilchristyR. (M. U.					
	TENER DISTRICT		The succession		D-15	pul rey de gokult de gerde.	
F	The Markette	(2.0)		and the second	1 200		PER IN
	表 TREAT 12 10					A CAMPA	
3				no de sa			
						WINDEN TO	Born M
			OPERA	TION	S RE	CORD BOOK APPENDIX	R.A.F.
					(and the second	CARRIED OUT	FORM 54
			By	No 78 S	quadron Bi	reighton, SECRET PAGE N	0. 36
761-95II) 799-95II)	Wt. 22229—1724 70M 8/43 Wt. 44067—3384 150M 1/4	T.S. 700 4 T.S. 700	For 1	THE MONTH O	OF APR	Ti. 19 ½.	V
	AIRCRAFT	T			Тіме		
TE	Type & Number	Crew	Duty	UP	Down	DETAILS OF SORTIE OR FLIGHT	REFE
/1.1	Halifow 444 A	us.P/O.McLellan, A. (Ca	nt) Rombins	21 45	02 11		
/44	L.V. 815. At	s.SgtPhillips, M. (Na	v)	41 45	02 11		
	A.	us.Sgt.Hellingworth, (Bo JS.F/S.Brown, L. (W/	mb) ACHERES			The primary target was attacked and bombed at 23 57 hours, from a height of 13,000 feet; Target identified by spot	
		F/S. Kemp, H. (F/)	Eng)			markers, and visually by bend in river, Bombed on Green	
	Aus	F/S. Adams, H. (R. (R. (R. (R. (R. (R. (R. (R. (R. (R				spot markers, hree good fires seen on leaving Target atea,	
	Au	,,,,,,,,,,,,,,,,,,,,,,,,,,,,,,,,,,,,,,,					
/44	Halifax.111.	P/O.Winn, F. (ca)	pt) Bombing	21 14.7	02 15		
	L.K.829.	F/S. Wood, G. (Na.	mb) ACHERES				
		P/O.Paul. H. (Box Sgt. Walden, M. (W/O	mb) ACHERES		The pr	imary target was attacked and bombed at 23 58 hours, 'from a height of 13,000 feet. Target identified by P.F.F.	
		Sgt.Devies, D. (F/1	Eng)			Yallow and white T.I.s. and bent in river. Bombed concentra	tion
44		Sgt. Hickey, H. (R. C. Sgt. Wiggins, A. (M. C.	֥ }			of white T.I.s. P.F.F. very concentrated and several bomb	
			•				
24	Halifax, 111, Car	F/S Christianson P(Car Sgt.King G. (Nav	Bombing	21 55	02 05	The American property of the American State of the Company of the	
	M.Z.557.	Sgt.King, G. (Nat Sgt.Liston, J. Bon	nb) ACHERES			.The primary target was attacked and bombed at 23 59 hours.	
		F/S.Hale, A. (W/C	(qC			from a height of 13,000 feet. Target identified by white	***************************************
	Can	Sgt.Fleet, K. (R. C	Ing)			as ordered by Master Bomber, Large explosion at 00 00 hours	
		Sgt.Darani, H. M.	:}			in target area, no fires observed.	•
44		W/O.Buchanan, S. (Capt F/O.Raymont, F. (Nav)	Bombing	21 42	02 08		
			ACHERES	- 16-12-1		The primary target was attacked and bombed at 23 56 hours,	
		Sgt.Bailey, W. (F/Er Sgt.Harmer, J. (R.G.	ug)			from a height of 13.500 feet. Target identified by res spot fires and Red and Yellow T.I.s. Bombed concentration of Red	•
ou l		Sgt. Harmer, J. (R.G. Sgt. McCannon, J. (M.U.	}			and Yellow T.I.s. as instructed by Master Bomber. Good	
		ageamorations of the U.	/			concentration of bomb bursts.	
1.2:	1074 Par 1444			-			
	L.V.869. Aus.	F/L.Broadhurst, J. (Capt F/O.Wyllie, J. (2nd)		21 35	0200		
		P/L Sanders. R. (Nav)				A DESCRIPTION OF THE PROPERTY	
		F/S. Jamieson, A. (Homb F/S. Phillips, N. (W/Op	ACHERES			The primary target was attacked and bombed at 23 53 hours, from a height of 13,000 feet. Target identified by White fla	-
	r'a' 16. · · \$	gt. berkworthy, G. (F/En	g)			and Red spot fires, Bombed T.I.s. Red as ordered by Master	r.ez
		gt.Evans, L. (R.G. gt.Freemantle, J. (M.U.		31,32		Bomber, Several minoe explosions observed in target area,	
			1964			SERVE HAS THE TOURS OF THE PROPERTY OF THE PRO	
	The second secon	A CHIEF OF THE PARTY OF THE PAR		4			

* 3	PUBLIC RECORD OFFICE	1	2	3	14	5	100
AIR 27/66	1			1	1	2	1
COPYRIGHT - NOT TO BE RE	PRODUCED PHOTOGRAPHICALLY	THOUT P	ERMIS	SION		111	



orange - and	AIRCRAFT			D	Ттме		DETAILS OF SORTIE OR FLIGHT			
DATE	Type & Number	Crew		DUTY	UP	Down	DETAILS OF SORTIE OR PLIGHT	REFERENCE		
50/4/44	Halifax.111.	Sgt. Wheatley,	J. (Capt)	Bombing	21 37	02 45	nest and the state of the state			
	Can	P/O.Robson,	R. (Bomb)	ACHERES			The primary target was attacked and bombed at 23 56 hours, from a height of 13,000 feet. Target identified by Red and	WE 94 TO 1		
		Sgt.Rayner, Sgt.McEwan,	R. (F/Eng	(3)			Vellow markers and Red and Green spot fires. Bombed centre			
	7*2*563* YES	Sgt. Mockeridge, Sgt. Smith,	A. (R.G.) A. (M.U.)				of T.T.s. as instructed by Master bomber Some swattering of bombs to South of Targeti			
wing marky		Sgt.Smith,	A. (M. U.)				0. Jones 0. Jones 1. J.			
30/4/44	Halifax, 111,	P/O.Boswell,	J.Capt)	Bombing,	21 53	02 27				
	L.V.901. Can	F/O. Howes,	C. (2nd I S. (Nav)	11t)			The primary target was attacked and bombed at 23 59 hours,			
		F/S.Crosby,	J. (Bomb)	ACHERES			from a height of 13,000 feet. Target identifed by Red T.I.s. Bombed on red spet fires, Minor explosions seen during run			
		Sgt.Herring, Sgt.Holcombe,	J. (F/Eng	2)			up to target area.			
30 J W.	Harrigan II Can	Sgt.McCullough, Sgt.Chittenden,	T. (R.G. H. (M.U.		31.79	100 00				
30/4/44	Halifax, 111Can	F/S.McLear, LT. Evans,	M. (Capt)	Bombing	21 49	02 22.				
	Can	Sgt.Kelley,	C. (Nav) S. (Bomb)	ACHERES			The primary target was attacked and bombed at 00 Othours, from a height of 13,000 feet. Target identified by white			
		F/S.Connor,	R. (W/Op) D. (F/Eng)				T.T.s. and visual of river Bombed cluster of white T.I.s.			
<u> </u>	Can	W/O.Woods, F/S.Angus,	D. (R.G.) J. (M.U.)				P.F.F. very concentrated and three good fires seen in targe ahea, with several bomb bursts seen in and around T.I.S.	t 		
20/1./11	Halifax,111,	FAL.Murray,	W. (Capt)	Bombing	21 36	01 58				
30/4/44		E/A Trwin-	D. (Natr)		2120		The primary target was attacked and bombed at 23 55 hours,	22.511		
······································		F/O.Cooper.	L. (Bomb) N. (W/Op) W. (F/Eng)	ACHERES			from a height of 13,000 feet; arget identified by Red spot fires and Yellow T.I.s. Bombed overshoot of Red T.I.s.			
	31.1.0	Set.McTlrov.	A. (R.G.)				as instructed by master bomber, Bombing concentrated,			
		P/O. Sanderson,	c.(M.U.)							
50/4/44	Halifax, 111, Au	F/S.Collett,	W. (Capt)	Bombing,	21 51	02 20				
		F/S. Fisher.	H. (Nav) C. (Bomb)	ACHERES			The primary target was attacked and bombed at 23 58 hours			
	Au	F/S. Skirmers Sgt. Martindale,	B. (W/Op)				from a height of 13,000 feet; Target identified by Yellow			
	Aus Aus	.Sgt.Tapper,	L. (R.G.)				Target as instructed by Master Bomber. Bombing concentrated	9		
	Aus.)	F/S.Greek,	G. (M. U.)							
	Mark Sunta					D. Aca	Cherry Co. Strike of Craff			

REFERENCES.

DETAIL OF WORK CARRIED OUT

By No 78 SQUADRON, BREIGHTON,

SECRET

The primary target was attacked and bombed at 00 00 hours,

PAGE No. 36/

(*12761-9511) Wt. 22229-1124 70M 8/43 T.S. 700 (*13799-9511) Wt. 44067-3384 150M 1/44 T.S. 700

FOR THE MONTH OF . 19.44

TIME AIRCRAFT Type & Number DATE CREW DUTY DETAILS OF SORTIE OR FLIGHT UP Down Halifax.111.Can.F/O.Hoffman,
L.V.872. F/O.Collier,
Sgt.Barker, 39/4/44 W. (Capt) Bombing 21 54 02 30

ACHERES

	Language Language	F/S.Fisher	C. (Bomb)	ACHERES			The primary target was attacked and pomped at 2, 25 and from a height of 15,000 feet; Target identified by Yellow	
	Aus	#/S. Skinnere	B. (W/Op)	-Veringer (in)				A
		Sgt. Martindale Sgt. Tapper,	T. (R.C.)			-	Target as instructed by Master Bomber. Bombing concentrated	
	Aus	F/S.Greek,	G. (M. U.)					
						Down	Desire or Source or Today (2017)	
	National Person & Breagness	CART		TO BY PAGE		No.		
	TATISTICAL CONTRACTOR						ZECHEL ZECHEL	
4							ACCUPATION OF STREET	
				OFERA	HON	S RE	CORD BOOK APPENDIX	R.A.F. FORM 541.
1.43					DETAIL OF	WORK C	ARRIED OUT	
	A constant			By I	To 78 SQUA	DRON, BRI	SECRET PAGE NO	361
(*13761—9511 (*13799—9511	Wt. 44067-3584 150M 1/4	T.S. 700 4 T.S. 700		For 7	гне Монтн о	F AP	2IL 19.44.	
DATE	AIRCRAFT Type & Number	Crew		Dury		Гине	Details of Sortie or Flight	REFERENCE
70/1/11	Halifax. 111.Ca	TI/O Hopenson	W. (Capt)	Bombing	Up 21 54	Down 02 30		
39/4/44	L.V.872.	F/0.Bell,	W (Nav)		21 94	02 JU		ļ
		F/O.Collier, Bgt.Berker,	R. (Bomb)	ACHERES			The primary target was attacked and bombed at 00 00 hours, from a height of 13,200 feet. Identified by Red and Green	
		Sgt.Burn,	K. (F/Eng)			spot fires, and bombed on same . Aircraft arrived at	
•	Car	Sgt.Marley, n.Sgt.Laing,	G. (R.G.) R. (M.U.)				end of attack and only a few T.I.s. were seen.	
	Ua.	- La Caracia de						
30/4/44	Halifax, 111.	F/L.Davies,	D. (Capt)	Bombing	21 39	01 56		
	L.V.868. Cen	P/O. Andrews, P/O. Spence.	V. (Nav)	b)			The primary target was attacked and bombed at 23 53 hours,	
	Can	F/O.McNabney,	J. (Bomb)	ACHERES			from a height of 13, 500 feet. Target identified by Red and	G
		F/S.Parton, Sgt.Cadman,	W. (W/Op)	······			Green spot fires bend in river and visual of marshalling yard. Bombed single white T.I. as instructed by Master	
		Bgt.Lillico.	G. (R.G.)	<i>,</i>			Bomber, P.F.F. marked target accumately, two Red explosion	3
		Sgt.Firth,	J. (M.U.)				seen and several bomb bursts in and around T.I.s.	
	1.0%							
50/4/44	Halifax.111.Au	F/O.Daw,	L. (Capt)		21 40	0210		
	21. 5511	Sgt.Gaylor,	K. (Bomb)	ACHERES			The primary target was attacked and bombed at 23 53 hours,	
		Sgt. Hayes,	A. (W/p) S. (F/Eng				from a height of 13,000 feet. Target identified by Red and Green spot fires and visually. Bombed on mean of the white-	
		Sgt.Brewett,	A. (R.G.)				T.I.s. as instructed by Master Bomber. Two heavy explosions	
		Sgt. Eerl,	- В. (М. Б.)				seen in barget area and also two large Red fires.	
30/4/44	Halifax, 111.	F/S.Prichard,	D. (Capt)	Bombing	21 46	02 17		
	L.W. 520. Can		E. (Nav) C. (Bomb)	AGTTOTOG			The primary target was attacked and bombed at 23 56 hours.	
		Sgt.Kelly.	E. (W/op)				from a height of 13,000 feet. Target identified by P.F.F. f	
		Sgt.Bingham,	W. (F/Eng))			also bend in river. Rombed South of Yellow T.I.s. as instru- by Master Bomber. P.F.F. very Concentrated. Three large	ted
		Sgt. Forsyth, Sgt. Hinshelwoo	d, J. (M. U.)				yellowish fires seen burning in target area. 4X 1,000 1b;	
							hung up.	
30/4/44	Halifax, 111.	F/S.Prince,	M. (Capt)	Bombing	21 44	02 12		
J-9 -4 4-15	-L.W.511	Sgt. Waddell,	M. (N V)		21 44	02 12		
	Can.	F/O. Nelson, Sgt. Nicholson,	L. (Bomb) B. (W/op)	ACHERES			The primary target was attacked and bombed at 23.55 hours.	
		Sgt. Butler,	C. (F/Eng)				from a height of 13,000 feet. Target identified by Red and Yellow T.I.s. Bombed cluster of Red and Yellow T.I.S. Good	
	4	Sgt.Raper,	S. (R.G.) J. (M.U.)				concentration of T.I.s. and bombing.	•
	uan.	Sgt.Duncan.	d. (M. U.)					SEED VILLEON

PUBLIC RECORD OFFICE	1	2	3	4	5	
Reference:-	1			- 1	- 1	
AIR 27/661		1	1	- 1	2	
COPYRIGHT - NOT TO BE REPRODUCED PHOTOGRAPHICALL	Y WITHOUT PERMISSION					